

## Appendix A Planning Process

## A.1 Sacramento County Step 1: Organize to Prepare a Plan

#### (a). Involvement of Community Land Use and Comprehensive Planning

In addition to attending meetings, providing draft text for inclusion in the plan, reviewing plan documents, and coordinating input from other departments and stakeholders, Sacramento County and City of Sacramento planners also provided information on development since the last plan, mapping and details on future development areas, input on current mitigation capabilities, coordination with other planning mechanisms, and input on capabilities including in-progress modifications to various County plans, ordinances, and associated documents specific to Sacramento County's floodplain management program.

#### Sacramento County Planners

- Sacramento County Office of Planning and Environmental Review (John Lundgren, Senior Planner and Todd Taylor, Associate Planner)
- City of Sacramento Community Development Department, Planning Division (Remi Mendoza, Associated Planner)

Other planners to the process included Jeanine Foster and Chris Morrison, professional planners with Foster Morrison, the consultant for this LHMP Update, as well as other planners and staff from the incorporated communities and other participating jurisdictions involved in future land use development decisions for the Sacramento County Planning Area.

## (b). Staff of County Departments on HMPC with Expertise on CRS Step 7 Activities

In order to promote the integration of CRS into this planning process, the representatives from the Sacramento County and the City of Sacramento were selected based on their areas of expertise relative to the CRS mitigation categories as detailed in Table A-1.

Table A-1 Sacramento County Planning Area Staff Capability with Six Mitigation Categories

Jurisdiction/Departments		Property Protection	Natural Resource Protection	Emergency Services	Structural Flood Control Projects	Public Information	Other
Sacramento County							
Department of Water Resources/Flood Management and Engineering, George Booth	X	X	X		X	X	X
Emergency Services, Mary Jo Flynn-Nevins, Interim Chief of Emergency Services	X	X	X	X	X	X	X

Jurisdiction/Departments	Prevention	Property Protection	Natural Resource Protection	Emergency Services	Structural Flood Control Projects	Public Information	Other
Office of Planning and Environmental Review, John Lundgren, Senior Planner	X	X	X	X		X	X
City of Sacramento	<u>'</u>						
Department of Utilities, Rosa Millino, Senior Engineer	X	X	X		X	X	X
City, Office of Emergency Management, Daniel Bowers	X	X	X	X	X	X	X
Community Development Department Planning Division, Remi Mendoza, Associate Planner	X	X	X		X	X	X

## List of Hazard Mitigation Planning Committee Invitees

Jurisdiction	Name	Email	Name	Email	Name	Email
Cities						
City of Citrus	Dirk Medema	dmedema@citrusheights .net		CityClerk@citrusheigh ts.net		citymanager@citrusheig hts.net
Heights	Eric Singer	esinger@citrusheights.n et				
City of Elk Grove	Jeff Werner	jwerner@elkgrovecity.or	Amittoj Thandi	athandi@elkgrovecity.		
City of Isleton	Charles Bergson	cbergson@cityofisleton. com	Yvonne Zepeda	yvonne.zepeda@cityof isleton.com	Joe Fonbue na	publicworks@cityofislet on.com
City of Rancho	Dalia Fadl	dfadl@cityofranchocord ova.org	Albert Stricker	astricker@cityofranch ocordova.org	Cyrus Abhar	cabhar@cityofranchoco rdova.org
Cordova	June Cowles	jcowles@cityofranchoco rdova.org				
City of Sacramento	Rosa Millino	RMillino@cityofsacrame nto.org	Neal Joyce	njoyce@cityofsacrame nto.org	Kelly Sherfey	KSherfey@cityofsacra mento.org
	Remi Mendoza	rmendoza@cityofsacra mento.org	Jessica McCabe	JMcCabe@cityofsacra mento.org	Kristy Lai	KLai@cityofsacrament o.org
	Lisa DeKlinski	ldeklinski@cityofsacram ento.org	Yanelis Rios	yrios@cityofsacrament o.org	Richard Coombs	rec1146@aol.com
			Jeanelle Gottlob	jgottlob@cityofsacram ento.org	Greta Soos	GSoos@cityofsacramen to.org
	Daniel Bowers	DBowers@cityofsacram ento.org	Lauren Groves	lgroves@cityofsacram ento.org	Julie Lim	jlim@cityofsacramento.
	Matt Hertl	mhertel@cityofsacrame nto.org	Roshini Das	rdas@cityofsacrament o.org		
City of Folsom	Ryan Neves	rneves@folsom.ca.us	Bryan Holm	bholm@folsom.ca.us	Steve Krahn	skrahn@folsom.ca.us
	Dave Nugen	dnugen@folsom.ca.us	Ken Cusano	kcusano@folsom.ca.us		
City of Galt	Trung Trinh	ttrinh@ ityofgalt.org	Mark Clarkson	mclarkson@cityofgalt.	William Forrest	bforrest@cityofgalt.org
	Michael Selling	mselling@cityofgalt.org	Jason Behrma nn	jbehrmann@cityofgalt. org		
County of Sa						
Sac County DWR	George Booth	boothg@saccounty.net	Shayan Rehman	rehmans@saccounty.n et	Dave Bolen	bolend@saccounty.net
	Dawn Pimentel	pimenteld@saccounty.n et	Rod Goss	gossr@saccounty.net	Archie Wright	wrighta@saccounty.net

Jurisdiction	Name	Email	Name	Email	Name	Email
	Heidi Huber	huberh@saccounty.net	Mike Johnson	johnsonm@saccounty. net	Todd Peterson	petersont@saccounty.n
	Dana Booth	boothd@saccounty.net	Dave Tamayo	tamayod@saccounty.n		
Sac County Building Dept	Nancy Springer	nspringer@saccounty.ne t				
SCWA Water	Kerry Schmitz	schmitzk@saccounty.ne t	John Kern	kernj@saccounty.net	Tom Pasterski	pasterskit@saccounty.n et
	Forrest Williams	williamsf@saccounty.net	Darryl Eck	eckd@saccounty.net		
Sac OES	Mary Jo Flynn	flynnm@saccounty.net	Matthew Hawkins			
Solid Waste	Etienne Ozorak	ozorake@saccounty.net				
Sac Sewer / SASD	Roy Carlson	carlsonr@saccounty.net	Luisa Gomez	GomezLu@saccounty.	Dillon Miele	mieled@saccounty.net
/Regional Kyle Frazier	-	frazierk@sacsewer.com	Steve Moore	moorest@sacsewer.co m	Steve Nebozu k	nebozuks@sacsewer.co m
	Vyomi Upadhyay	upadhyayv@sacsewer.co m	Piper Crawfor d	crawfordp@sacsewer. com	Michael Redfern	redfernm@sacsewer.co m
Sac County Airports	Scott Fujikawa	fujikawas@saccounty.ne t	Chad Willis	willisc@saccounty.net	Glen Rickelto n	RickeltonG@saccounty .net
Sac County DOT	Ron Vicari	vicarir@saccounty.net	Kyle Hines	hinesk@saccounty.net		
	Lu Li	lil@saccounty.net	Steve White	whitest@saccounty.ne t	Melissa Wright	wrightme@SacCounty. NET
	Lupe Rodriguez	rodriguezl@saccounty.n et				
Sac County Parks	Liz Bella	bellase@saccounty.net	Michael Doane	doanem@saccounty.n		
Sac County Planning	John Lundgren	lundgrenj@saccounty.ne t	Todd Smith	smithtodd@saccounty .net		
	Leighann Moffitt	MOFFITTL@saccounty .net	Todd Taylor	taylorto@saccounty.ne		
Sac County IFS	Mark Rains	rainsm@saccounty.net	Susan Goetz	goetzs@saccounty.net		
Air Quality (if need grant)	Shelly Jiang	SJiang@airquality.org	Judy Robinso n	robinsonju@airquality. org		jarno@airquality.org
		jchan@airquality.org	Matthew Renfro	mrenfro@airquality.or		

Jurisdiction	Name	Email	Name	Email	Name	Email
SW Quality			Dana Booth	boothd@saccounty.ne		
SAFCA	Pete Ghelfi	ghelfip@saccounty.net	Richard Johnson	johnsonr@saccounty. net	Gary Bardini	BardiniG@saccounty.n et
Radio Communicat ions	Paul Wilcox	Wilcoxp@saccounty.net				
Sac County Agriculture	Diane Acosta	acostad@saccounty.net	Chrisand ra Flores	florescj@saccounty.ne t		
Health and Human Services	Karen Olson	OlsonK@SacCounty.ne t				
Fleet Enterprises	Keith Leech	leechk@saccounty.net				
County Health	Ms. Prabhjot Johnson	johnsonp@saccounty.ne t	Hannah Aaborg	AalborgH@saccounty. net	Carlos Cossio	CossioC@saccounty.ne t
	Megan Floyd	FloydM@saccounty.net	Kelly McCoy	MccoyK@saccounty.n	Barcello s. Mark	barcellosm@saccounty.
tal Mgmt	Dennis Karidis	KaridisD@saccounty.ne t				
Public Info.	Brenda Bongiorno	bongiornob@saccounty.	Andrea Sandoval	SandovalA@saccount y.net		
Reclamation	Districts					
RD 341	Juan Mercado		Patrick Ervin	pwervin@wbecorp.co m	Bob Wagner	rcwagner@wbecorp.co m
RD 800	Brian Takemori		Patrick Ervin		Bob Wagner	rcwagner@wbecorp.co m
RD 563	Chris Neudeck	cneudeck@ksninc.com			Steve Sinnock	ssinnock@ksninc.com
RD 554	Gil Labrie	GLabrie@dccengineerin g.net			Daniel Wilson	
RD 556	Gil Labrie					
RD 1002	Gil Labrie					
BALMD	Gil Labrie					
RD 563	Chris Neudeck					
RD 1601	Chris Neudeck		Jacob Bejarano		David Brown	257-4241
RD 2111	Chris Neudeck		Jacob Bejarano		Daniel Wilson	daniel@kaydix.com
RD 3	Gil Cosio	cosio@mbkengineers.co m	Ken Pucci	776-1945		

Jurisdiction	Name	Email	Name	Email	Name	Email
RD 551	Darrell Ferreira	775-1941				
Am Riv Flood Control	Tim Kerr	tkerr@arfcd.org				
RD 1000	Kevin King	kking@rd1000.org				
RD 369 Locke	Clarence Chu	776-1661				
RD 813	Thomas Herzog					
RD 349	Frederick Wheeler	775-1516				
RD 744	Russ Van Loben Sels	(916)439-3290				
RD 746	Hood					
CA DWR MA9						
Water Distri	cts					
Elk Grove Water Dist	Mark Madison	MMadison@egwd.org	Travis Franklin	tfranklin@egwd.org		
California American Water	Brian McCord	Brian.McCord@amwate r.com				
City of Sacramento Water						
Fruitridge Vista Water		916-443-2607	Danilo Sanchez	des@cpuc.ca.gov		
Golden State Water		800-999-4033	Karla Tejada	karla.tejada@gswater.c om	Brandyn Handco cks	brandyn.hancocks@gs water.com
Sac Suburban Water	Mike Huot	mhuot@sswd.org	916-972- 7171			
Del Paso Manor Water		916-487-0419	Debra Deswick	debrasedwick@sbcglo bal.net		
Carmichael Water	Chris Nelson	chris@carmichaelwd.org	Laura Strand	laura@carmichaelwd.o		
Fair Oaks Water		customerservice@fowd. com	Michael Misenbo ym	mmisenboym@fowd.c om		
Citrus Heights Water	Rebecca Scott	rscott@chwd.org		custserv@chwd.org		

Jurisdiction	Name	Email	Name	Email	Name	Email
Orangevale Water	Joe Duran	jduran@orangevalewate r.com				
San Juan Water						
City of Folsom Water						
Rio Linda/Elver ta Water						
Natomas Water District		nwadmin@natomaswate r.com				
SCWA (see above County)						
Rancho Murieta CSD	Paul Siebensohn	psiebensohn@ranchom urietacsd.com				
Regional Water Authority						
School Distr	ricts		,		,	
Los Rios Community College Dist	Julia Coleman	colemaj2@losrios.edu	Anita Singh	singha@losrios.edu	Debbie Turner	turnerd@losrios.edu
Twin Rivers Unified School Dist		www.twinriversusd.org	Greg Rash	Greg.Rash@twinrivers usd.org		
Center USD		www.centerusd.org	Mike Jordan	mikejordan@centerus dk12.ca.us		
San Juan USD		www.sanjuan.edu				
Sacramento City USD		www.scusd.edu		miamah- reed@scusd.edu		Victoria- Flores@scusd.edu
Arcohe USD		www.arcohe.net	Lori Salfen	salfen@arcohe.net		
Elk Grove USD		www.egusd.net				
Elverta USD		www.ejesd.net	Elizabet h Golchert			
Folsom Cordova USD		www.fcusd.org				

Jurisdiction	Name	Email	Name	Email	Name	Email
Galt Joint Elementary SD		http://gjusesd- ca.schoolloop.com				
Galt Join HS SD		www.ghsd.us				
Natomas USD		www.natomasunified.or				
Rio Delta USD		http://rdusd- ca.schoollop.com				
Robla School District		www.robla.k12.ca.us				
Sacramento County Office of Ed		www.scoe.net		jorrock@scoe.net		nwoodsandrews@scoe. net
Cal State Sacramento	Bob Hitomi	hitomib@csus.edu	Kirtland Stout	kirrland@csus.edu		
Park Distric	ts – only if t	hey need a grant				
Fair Oaks Park		www.forpd.org	Kris Borders	kborders@fairoakspar k.org		
Rio Linda Park		www.rleparks.com				
Orangevale Park						
Mission Oaks Park		www.morpd.com				
Southgate Park		www.southgaterecandpa rk.net			Juanita Cano	jcano@southgaterecand park.net
Arcade Creek Rec and Park			Stephen Fraher	sfraher@acrpd.com		
Fire District	s - only if th	ney need a grant https://	/www.srf	ecc.ca.gov/SCFCA/de	epartmer	nts.htm
Courtland FD		www.courtlandfire.com				
Delta FD		www.riverdeltafire.com				
Wilton FD		www.wilton-fire.org				
Sacramento Metro FD	Ty Bailey	Bailey.ty@metrofire.ca.g			Mike Teague	teague.michael@metrof ire.ca.gov
		Johnson.maurice@metr ofire.ca.gov	Robert Bruce	Bruce.robert@metrofi re.ca.gov		Hein.Randall@metrofir e.ca.gov
Sacramento City FD		City of Sacramento				
Isleton FD		City of Isleton				

Jurisdiction	Name	Email	Name	Email	Name	Email
Walnut Grove FD		https://www.walnutgro ve-ms.com/fire- department				
Elk Grove FD		www.egtfire.org				
Cosumnes CSD Fire	Felipe Rodriguez	feliperodriguez@csdfire.		troybair@csdfire.com		
Galt FD		City of Galt				
Herold FD		www.heraldfire.com				
Folsom FD						
External Ag	encies					
NOAA/NW S/ River Forecast	Michelle Mead	michelle.mead@noaa.go v	Alan Haynes	alan.haynes@noaa.gov		
CA OES	Jose Lara	jose.lara@caloes.ca.gov	Megan Walton	megan.walton@caloes. ca.gov	Victoria LaMar- Haas	victoria.lamarhaas@cal oes.ca.gov
				Lindsey.stanley@caloe s.ca.gov		
Placer County	Young Rodriquez	yrodrigu@placer.ca.gov	Mary Keller			
SMUD	Kathleen Ave	kathleen.ave@smud.org	Sarah Staley	sarah.staley@smud.org		Patrick.Durham@smud .org
	Toni Hoang	toni.hoang@smud.org				
CA DWR	Sami Nall	Sami.nall@water.ca.gov	Kelly Soule	kelly.soule@water.ca.g ov	Anitra Pawley	Anitra.Pawley@water.c a.gov
	Maria Lorenzo- Lee	mlorenzo@water.ca.gov	Sylvia Reynoso	Silvia.reynoso@water. ca.gov		
FEMA Reg. IX	Emma Reed	emma.reed@fema.dhs.g ov	Xing Liu	xing.liu@fema.dhs.gov	Edie Lohman n	Edith.Lohmann@fema. dhs.gov
Sutter County	Zach Hamill	zhamill@co.sutter.ca.us				
City of Roseville	Brian Walker	WalkerBrian@Roseville.				
Caltrans	Bruno Costa	Bruno.Costa@dot.ca.go v	Will Schilling	Will.Schilling@dot.ca.		
US Army Corps of Engineers	Hunter Merritt	Hunter.Merritt@usace.a rmy.mil				
Central Valley Flood Protection	Connie Perkins	Constance.PerkinsGuto wsky@cvflood.ca.gov				

Jurisdiction	Name	Email	Name	Email	Name	Email
Central Valley Flood Control Assoc	Melinda Terry	melinda@floodassociati on.net				
СНР		vtgonis@chp.ca.gov	Lieutena nt Robin Johnson	rojohnson@chp.ca.go v	Lieutena nt Brian Maynard	BMaynard@chp.ca.gov
FBI		dfdewaal@fbi.gov				
Mosquitoe- Vector		gwgoodman@fightthebi te.net				
Yolo County		douglas.brim@yolocoun ty.org				
KSN	Liz Ramos	eramos@ksninc.com				
MBK	Tina Anderson	anderson@mbkengineer s.com				
Save the American River Association	Betsy Weiland	flweiland@yahoo.com				
Sacramento Area Creeks Council	Alta Tura	saccreeks@gmail.com				
Regional Center for Volunteeris m	Holly Brown	hbrown@communitylin kcr.org	Mika Guevarr a	mguevarra@communi tylinkcr.org		
Law Enforce	ement					
County Sheriff	Kim Love	klove@sacsheriff.com	Scott Jones	sheriff@sacsheriff.co m	Mark Cherry	mcherry@sacsheriff.co m
	Gen Saelee	gsaelee@SacSheriff.com	Cody Cotton	ccotten@SacSheriff.co m	Sgt. Ramie Folena	rfolena@sacsheriff.com
Elk Grove PD	Eric White	ewhite@elkgrovepd.org	Brian Noblett	bnoblett@elkgrovepd.		pkent@elkgrovepd.org
				jkearsing@elkgrovepd. org		
City Sac PD	Officer Rooney	rooney@pd.cityofsacra mento.org	Linda Amelia	linda@chaplaw.us		
Public						
Point Pleasant	Water Hoppe	walterjhoppe@gmail.co m				

Jurisdiction	Name	Email	Name	Email	Name	Email
Hood/Elk Grove	Mario Moreno	modfromhood@yahoo.				
	Joan Alston	alstonjoan@comcast.net				
Delta RD755	Ginny McClain	ginny@greeneandhemly. com				
Delta			George Whitney	916-367-2416	Emily Poppalar do	pappalardo@mbkengin eers.com
	Russ Van Loben Sel	msvls@cwo.com	Daniel Wilson	daniel@kaydix.com		
	Donis Waley	portabellainteriordesign @yahoo.com	M/M Saberin	saberin@frontiernet.n et	Peter Stone	peterwesleystone@gmai l.com
	M/M Teteak	giranch@frontiernet.net	Bill Virvitch	virvitch@aol.com	Tim Hodgso n	tim@timhodgson.us
			Pam	spammyrussell@gmail. com	M/M Franusic h	michelle_franusich@ya hoo.com
	Homer Herod	Hkhapp@aol.com	Bob Berger	bob33berger@gmail.c		
River Road	Lee and Barbara Woodland	hardhead131@yahoo.co m				
Rio Linda	Donna Emmerich	deyoungliving@gmail.co m				
rep flood loss	Woodside	office@woodsidehoa.co m	Kim Edwards	kimberlyedwards00@c omcast.net	Lyn Efkin	seebogierun@aol.com
Orangevale	Javed Siddiqui	javed.siddiqui@jtsengine ering.com				
Folsom resident	Edie Lohmann	Edith.Lohmann@fema. dhs.gov				
Arden Bluffs						
Rio Linda and Elverta	Charlea Moore	Charhorseranch@aol.co				
Sac City residents	B.G. Heiland	Brian.Heiland@water.ca .gov			Dan Henders on	Dhenderson@esri.com
	Derek Larsen	derek@larsenwurzel.co m				
Resident	William Olmsted	wolmsted@comcast.net	Ivan Gennis	ivan.gennis@gmail.co m	Jim Gillum	jim@gillumco.com
	George Witney	gbwhitney@gmail.com	Alan Vail	arvail@sbcglobal.net	Amber Mace	mace.ucdavis@gmail.co m

Jurisdiction	Name	Email	Name	Email	Name	Email
	Curtis Alling	curtis.alling@ascentenvi ronmental.com	Emmers on Zapapat a	ezapata@cityofsacrme nto.org	Rob Mead	Rob.Mead@comcast.ne t
	Chris Ferrari	cferrari@geiconsultants.	Ann Kohl	kohl@cwo.com	Spencer Eberle	spencer@spencereberle.
	Linda Ford, Metro Fire CERT	metrofirecert@gmail.co m	Jillian Powell	jillianjpowell@gmail.c om		
City EG resid	Lance Armstrong	lance.egcitizen@gmail.c	Gilbert Mendes			
Valley Vision	Meg Arnold	meg.arnold@valleyvisio n.org				
Realtor						
Locke resident						
Natural Resource	Julia Kim	jkim@lgc.org				
Environmen tal Justice	Amanda	amanda@ejcw.org	Colin Bailey	colin@ejcw.org		
Franklin res	Wendi Wilkinson	wendi.wilkinson@cdfa.c a.gov	Diane Kirkland	dianekirk@frontiernet.		
Orangevale	Richard Rozumowic z	awe@areawesteng.com				
City of Sacramento	Pritpaul Phangureh	psphangureh@gmail.co m	Alain Iones	alain@allstate.com	HONG, VI DUC	vihong@hotmail.com
Residents	Jennifer Caldwell	doncald@hotmail.com	Sandy Holsopp le	Sandy.Holsopple@pcb s-services.com	Alex Sturm	apsturm@ucdavis.edu
	Clair Davis	Clair.Davis@fortwortht exas.gov	Rebecca Setliff	rsetliff@cityofnapa.or	Dieri L	93cobrarims@gmail.co m
	Ruby Esparza	ruby.cornejo@ymail.co m	Susan Hurtado	mzsueq81@aol.com	Dave Olson	dave@olsonconstructio ninc.com
	Ed Davis	EdDavis@mbk.com	Monique Alcala	americasplumbing@m sn.com	Barbara Hale	Bhale3@gmail.com
			Lori Nelson	loreenee@msn.com	Violetta Corral	Violetta.Corral@safecu. org
	Casey Croxford	casey@teamsia.com	Monique Alcala	americasplumbing@m sn.com	Violetta Corral	Violetta.Corral@safecu.
	Garret Heisinger	gheisinger@financeofa merica.com	Kimberl y Menager	kimberly@fairwaynapa .com	Ron Peden	RonPeden@pedenprop erties.com
	John Lee	john@greyscale.llc	Nazariy Pavlitski y	npavlit@hotmail.com	Gary	message1189@gmail.co m

Jurisdiction	Name	Email	Name	Email	Name	Email
	Monique Alcala	americasplumbing@msn .com	Donald Younker	ditsomen@gmail.com	Marvin R Hamon	mhamon@mrhamon.co m
	M.mareka	mmareka D <mmareka@gmail.com &gt;</mmareka@gmail.com 	Christop her Teng		Alex M.	alex.martynovskiy@gm ail.com
	Kevin Prior	kevin@cmsplumbers.co m	Richard Taylor	ddtay38lor@gmail.co m	Chris Adams	cadams@ebiconsulting.
	Stanley Ngan	ngan.stanley@gmail.co m	Chris Adams	cadams@ebiconsultin g.com	Collin Ma	collin.dvc@gmail.com
	B.G. Heiland	Brian.Heiland@water.ca .gov	Angie Ly	angiely314@yahoo.co m		
	Dennis and Dianne Markin	dianne@themarkinfamil y.com	Jacob Broussar d	Jacobocito25@gmail.c	Derek Larsen	derek@larsenwurzel.co m
	Rashid	ruk239@aol.com	N/a	houseb101@gmail.co m>	Dan Henders on	Dhenderson@esri.com
	Christina Saechao	csaechao06@gmail.com	Katherin e Marcil	kat.marcil@gmail.com	Tom Monaha n	tmonahan1947@yahoo. com
NOT LABELED		vmihanovich@commun itylinkcr.org	Wendi Wilkinso n	wendi.wilkinson@cdfa .ca.gov;		
Bill Sessa Woodside Homeowner s Assocation	Bill Sessa	bsessa1064@aol.com				

## Hazard Mitigation Planning Committee Participant List

Name/Title	Title	Department/Agency/ Affiliation
Alan Haynes		NOAA/NWS/California Nevada River Forecast Center
Alan Vail	Managing Partner	Resident/VCS Consulting
Alexander Barba		Sacramento County DWR
Amittoj Thandi	Engineering Services Support Manager	City of Elk Grove
Angelina Wu		City of Sacramento
Anitra Pawley	Program Manager	In-Delta Investments, Division of Multibenefits, CA DWR
Ann Kohl		AA Sierra Branch Committee; kohlvista@cwo.com

Name/Title	Title	Department/Agency/ Affiliation
Anne Del Core		Resident of Sierra Oaks Vista; annedelcore@gmial.com
Barb McGowan	DCC Engineering	BALMD (RDs 317, 407, 2607) BMcGowan@dcceng.net
Ben Ashby		CHP East Sacramento Area
Bill Darsie		KSN Engineers, RD 2111,1601, 563
Bill Forrest		City of Galt Public Works
Bill Sessa		Woodside Homeowners Association
Brandon Mitchell		Sacramento County Water Resources mitchellbr@saccounty.net
Brenda Bongiorno		Sacramento County Public Works
Brenna Howell		Howell Consulting
Brian Hensley		Citrus Heights Water District; bhensley@chwd.org
Brian McCord	Director Operational Risk Management	California American Water
Brian Walker	Sr Engineer/Floodplain Manager	City of Roseville
Charles Bergstrom		City of Isleton; cbergson@cityofisleton.com
Chris Morrison	Lead Planner	Foster Morrison Consulting
Chris Neudeck		KSN Engineering/ cneudeck@ksninc.com
Christen Bennett		Sacramento County Water Agency; bennettchr@saccounty.net
Clair Davis	Floodplain and CRS Administrator	City of Fort Worth TX
Connie Perkins	Senior Engineer	Central Valley Flood Protection Board and City of Sacramento Resident
Connie Perkins	Senior Engineer	City of Sacramento Resident/ State CRS Coordinator
Dalia Fadl	Sr. Civil Engineer	City of Rancho Cordova
Dana Booth	Stormwater Quality Program Manager	Sacramento County
Daniel Bowers	Director of Emergency Management	City of Sacramento OEM
David Bolen		Sacramento County DWR
David Bolland		Bolland and Associates; Dave_bolland@outlook.com
Dawn Pimentel		Sacramento County DWR
Debbie Turner		Los Rios Community College District
Derek DeWaal		FBI; dfdewaal@fbi.gov
Derek Larson	Principal	Larsen Wurzel & Associates; derek@larsenwurzel.com
Dirk Medema		City of Citrus Heights
Emily Pappalardo		MBK Engineers

Name/Title	Title	Department/Agency/ Affiliation
Eric Singer	Assistant Planner	City of Citrus Heights; esinger@citrusheights.net
Forrest Williams		SCWA
George Booth		Sacramento County DWR/Sacramento Water Agency
Gilbert Cosio	Principal Engineer	MBK Engineers for RD 3 (North Delta RDs)
Gilbert Mendes		Home Owner Franklin Pond Area Elk Grove
Glen Rickelton		Sacramento County Department of Airports
Greta Soos	Assistant Planner	City of Sacramento Planning Department
Heidi Hampton		Sacramento Sheriff's Office RMAC
Heidi Huber		Sacramento County DWR
Holly Brown		Resident/SacRegion VOAD HandsOn Sacramento; hbrown@communitylinkcr.org
Hunter Merritt	Public Involvement Specialist	USACE SPK Sacramento District
Israel Tamiru	Jr. Engineer	City of Sacramento DOU itamiru@cityofsacramento.org
Jamie Arno		Sac Metro Air District jarno@airquality.org
Jamie Hudson		City of Elk Grove Emergency Management <a href="mailto:ihudson@elkgrovepd.org">ihudson@elkgrovepd.org</a>
Jamie McKinley		City of Sacramento; jmckinley@cityofsacramento.org
Jason D'Alessio		Sacramento County OES
Jeanelle Gottlob	Emergency Manager	Jenelle Gottlob
Jeanine Foster	Project Manager	Foster Morrison Consulting
Jeff Werner		City of Elk Grove
Jillian Powell		Resident
Jim Gillum		Public/Gillum Consulting, Inc.
John Lundgren	Sr. Planner	Sacramento County Planning Department
Juanita Cano		Southgate Recreation and Park District
Julia Coleman	Risk Management Specialist	Risk Management Los Rios College
Julie Lim	Sr. Staff Assistant	City of Sacramento Department of Utilities
June Cowles		City of Rancho Cordova Planning Department
Kamal Atwal	Principal Civil Engineer	Sacramento County DOT O&M atwalk@saccounty.net
Keith Leech		Sacramento County DGS Fleet Service
Ken Cusano	Fire Chief	Folsom Fire Department
Kerry Schmitz		Sacramento County Water Agency
Lauren Groves		City of Sac OEM (for Jeanelle Gottlob) lgroves@cityofsacramento.org
Levi Warr		CA DWR; levi.warr@water.ca.gov

Name/Title	Title	Department/Agency/ Affiliation
Linda Ford		Resident/Metro Fire CERT ;metrofirecert@gmail.com
Lisa Barsdale		Sac Metro Fire, (Barsdale.lisa@metrofire.ca.gov
Lisa Deklinski		City of Sacramento Department of Utilities
Liz Ramos		Kjeldsen, Sinnock & Neudeck, Inc
Lu Li	Dringing Civil Engineer	Sacramento County DOT; lil@saccounty.net
Lupe Rodriguez	Principal Civil Engineer	
M. T Lorenzo-Lee		Sacramento County Department of Transportation  Resident Pocket Area
Mark Barcellos		Sacramento County Environmental Management Department
Mark Cherry		Sacramento Sheriff's Office mcherry@sacsheriff.com
Mary Jo Flynn-Nevins		Sacramento County OES
Matt Demarco	Administrative Battalion Chief	Consumnes CSD Fire Department
Matt Hawkins	Emergency Manager	Sacramento County OES; hawkinsm@sacoes.org
Matt Hertel	Action Long Range Planning Manager	City of Sacramento
Matthew Renfro	CivicSpark Fellow	Sacramento Metropolitan Air Quality Management District
Megan Floyd	Environmental Specialist	Sacramento County EMD
Megan LeRoy		KSN Engineers; mleroy@ksninc.com
Megan Walton		Cal OES Recovery
Melanie Saucier		SAFCA
Melissa Wright	Senior Civil Engineer	Sacramento County Department of Transportation
Michael Doane		Sacramento Regional Parks; doane@saccounty.net
Michael Moncrief	Principal	MBK Engineers; moncrief@mbkengineers.com
Michael Redfern		Sacramento Area Sewer District
Mika Guevarra	Emergency Volunteer	Sacramento Region BOAD HandsOn Sacramento; mguevarra@communitylinkcr.org
Mike Johnson		Sacramento County DWR; johnsonm@saccounty.net
Mike Snelling	Director of Public Works	City of Galt
Neal Joyce	DOU Supervising Engineer	City of Sacramento Department of Utilities
Nestor Michelena		California Highway Patrol
Orlando Olivas		Sacramento County Dept. of Airports (for Glen Rickelton
Patrick Erwin		RDs 341 & 800/ Wagner & Bonsignore, Consulting Civil Engineers
Patrick Ji	Water Quality Engineer	City of Sacramento
Paul Kent	Emergency Manager	City of Elk Grove
Paul Siebensohn	Director of Field Operations	Rancho Murieta CSD

Name/Title	Title	Department/Agency/ Affiliation
Piper Crawford		Regional Sanitation District
Raymond Kong		City of Sacramento DOU rkong@cityofsacramento.org
Rebecca Scott		Citrus Heights Water District; rscott@chwd.org
Regina Cave		City of Citrus Heights rcave@citrusheights.net
Remi Mendoza		City of Sacramento Community Development Department
Rod Rodriguez	Emergency Services Coordinator	Placer County OES
Rosa Millino	Senior Engineer	City of Sacramento
Ryan Neves	Senior Engineer	City of Folsom
Saira Nisha		Public
Scott Fujikawa	Senior Civil Engineer	Sacramento County Department of Airports
Shayan Rehmans		Sacramento County DWR
Shelly Jiang	Climate Change Coordinator	Sacramento Metropolitans Air Quality Management District
Shelly Jiang	Climate Change Coordinator	Sacramento Metropolitans Air Quality Management District
Silvia Reynoso	Water Resources Engineer	Cal DWR
Spencer Eberle		Resident Old North Sacramento/ ARFC District Board of Directors
Steve Nebozuk		Sacramento Regional County Sanitation District/ Sacramento Area Sewer District
Steve White		Sacramento County Department of Transportation
Sylvia Reynoso	DOU Supervising Engineer	City of Sacramento
Tim Kerr		American River Flood Control District
Tina Anderson	Project Manager	MBK Engineers
Todd Taylor	Associate Planner	Sacramento County Planning
Tom Monahan		Public; tmonahan1947@yahoo.com
Tom Pasterski		SCWA
Tom Trexler		MBK Engineers
Toni Hoang		SMUD
Travis Franklin		Elk Grove Water District
Troy Bair	Deputy Fire Chief - Operations	Consumnes CSD Fire Department
Ty Bailey	Battalion Chief	Sacramento Metro Fire District
Valeri Mihanovich	Director	Public/The Regional Center for Volunteerism- Hanson Sacramento AND Sacramento Region Voluntary Organizations Active in Disaster
Victoria LaMar-Haas		Cal OES, Program Manager, Local Hazard Mitigation Planning

Name/Title	Title	Department/Agency/ Affiliation
Vyoini Upadhyay	Associate Civil Engineer	Regional Sanitation District/ SASD Part of Sanitation Districts Agency
Wendi Wilkinson	Senior Ag Env. Scientist	Home Owner Franklin Pond Area Elk Grove/ California Department of Agriculture

#### **Kickoff Meeting**

#### Kickoff Meeting Invite to Planning Team, Stakeholders, and Public

From: Jeanine Foster

Sent: Tuesday, August 25, 2020 11:14 AM

To: Jeanine Foster; Booth. George; dmedema@citrusheights.net; CityClerk@citrusheights.net; citymanager@citrusheights.net; jwerner@elkgrovecity.org; rbrown@elkgrovecity.org; murdoch@elkgrovecity.org; bfragiao@elkgrovecity.org; cbergson@cityofisleton.com; yvonne.zepeda@cityofisleton.com; publicworks@cityofisleton.com; dobrien@cityofisleton.com; dfadl@cityofranchocordova.org; astricker@cityofranchocordova.org; cabhar@cityofranchocordova.org; jcowles@cityofranchocordova.org; RMillino@cityofsacramento.org; njoyce@cityofsacramento.org; KSherfey@cityofsacramento.org; rmendoza@cityofsacramento.org; JMcCabe@cityofsacramento.org; KLai@cityofsacramento.org; Ideklinski@cityofsacramento.org; yrios@cityofsacramento.org; rec1146@aol.com; swinton@pd.cityofsacramento.org; jgottlob@cityofsacramento.org; GSoos@cityofsacramento.org; DBowers@cityofsacramento.org; lgroves@cityofsacramento.org; imcdonald@cityofsacramento.org; rneves@folsom.ca.us; bholm@folsom.ca.us; skrahn@folsom.ca.us; dnugen@folsom.ca.us; frodriguez@folsom.ca.us; ttrinh@ci.galt.ca.us; mclarkson@ci.galt.ca.us; wforrest@ci.galt.ca.us; mselling@ci.galt.ca.us; jbehrmann@ci.galt.ca.us; abernardino@ci.galt.ca.us; swinkler@ci.galt.ca.us; rehmans@saccounty.net; bolend@saccounty.net; pimenteld@saccounty.net; gossr@saccounty.net; wrighta@saccounty.net; huberh@saccounty.net; johnsonm@saccounty.net; petersont@saccounty.net; boothd@saccounty.net; tamayod@saccounty.net; schmitzk@saccounty.net; kernj@saccounty.net; pasterskit@saccounty.net; williamsf@saccounty.net; eckd@saccounty.net; flynnm@saccounty.net; ozorake@saccounty.net; carlsonr@saccounty.net; GomezLu@saccounty.net; mieled@saccounty.net; frazierk@sacsewer.com; moorest@sacsewer.com; nebozuks@sacsewer.com; fujikawas@saccounty.net; willisc@saccounty.net; RickeltonG@saccounty.net; vicarir@saccounty.net; hinesk@saccounty.net; lil@saccounty.net; whitest@saccounty.net; wrightme@SacCounty.NET; bellase@saccounty.net; doanem@saccounty.net; lundgrenj@saccounty.net; smithtodd@saccounty.net; MOFFITTL@saccounty.net; taylorto@saccounty.net; rainsm@saccounty.net; goetzs@saccounty.net; SJiang@airquality.org; robinsonju@saccounty.net; jarno@airquality.org; jchan@airquality.org; huddlestonj@sacounty.net;ghelfip@saccounty.net;johnsonr@saccounty.net;BardiniG@saccounty.net; Wilcoxp@saccounty.net; acostad@saccounty.net; OlsonK@SacCounty.net; leechk@saccounty.net; johnsonp@saccounty.net; AalborgH@saccounty.net; CossioC@saccounty.net; FloydM@saccounty.net; MccoyK@saccounty.net; barcellosm@saccounty.net; KaridisD@saccounty.net; bongiornob@saccounty.net; SandovalA@saccounty.net; pwervin@wbecorp.com; cneudeck@ksninc.com; stevemellow55@yahoo.com; ssinnock@ksninc.com; GLabrie@dccengineering.net; jbejarano@ksninc.com; daniel@kaydix.com; cosio@mbkengineers.com; tkerr@arfcd.org; kking@rd1000.org; eckman@water.ca.gov; MMadison@egwd.org; ecarlson@egwd.org; Brian.McCord@amwater.com; joseph.tanner@amwater.com; des@cpuc.ca.gov; karla.tejada@gswater.com; brandyn.hancocks@gswater.com; mhuot@sswd.org; fgayle@sswd.org; debrasedwick@sbcglobal.net; chris@carmichaelwd.org; laura@carmichaelwd.org; customerservice@fowd.com; mmisenboym@fowd.com; custserv@chwd.org; jreina-luken@chwd.org; jduran@orangevalewater.com; nwadmin@natomaswater.com; psiebensohn@ranchomurietacsd.com; jwoodling@rwah2o.org; kborders@fairoakspark.org; ssingh-martin@southgaterecandpark.net; jcano@southgaterecandpark.net; sfraher@acrpd.com; casentini.gregory@metrofire.ca.gov; teague.michael@metrofire.ca.gov; Johnson.maurice@metrofire.ca.gov; Bruce.robert@metrofire.ca.gov; Hein.Randall@metrofire.ca.gov; rpotter@sfd.cityofsacramento.org; jmsirney@sfd.cityofsacramento.org; krishubbard@csdfire.com; troybair@csdfire.com; James-hendricks@heroldfiredistrict.com; rphillips@folsomfsc.org; michelle.mead@noaa.gov; alan.haynes@noaa.gov; jose.lara@caloes.ca.gov; megan.walton@caloes.ca.gov; victoria.lamarhaas@caloes.ca.gov; Lindsey.stanley@caloes.ca.gov; yrodrigu@placer.ca.gov; kathleen.ave@smud.org; sarah.staley@smud.org; Patrick.Durham@smud.org; saminall@water.ca.gov; kelly.soule@water.ca.gov; Anitra.Pawley@water.ca.gov;

```
mlorenzo@water.ca.gov; emma.reed@fema.dhs.gov; xing.liu@fema.dhs.gov;
Edith.Lohmann@fema.dhs.gov; zhamill@co.sutter.ca.us; WalkerBrian@Roseville.ca.us;
Bruno.Costa@dot.ca.gov; Will.Schilling@dot.ca.gov; Hunter.Merritt@usace.army.mil;
Constance.PerkinsGutowsky@cvflood.ca.gov; melinda@floodassociation.net; vtgonis@chp.ca.gov;
rojohnson@chp.ca.gov; dfdewaal@fbi.gov; gwgoodman@fightthebite.net;
douglas.brim@yolocounty.org; klove@sacsheriff.com; Ssd-jonesmj@sacsheriff.com;
gsaelee@SacSheriff.com; ccotten@SacSheriff.com; ewhite@elkgrovepd.org; bnoblett@elkgrovepd.org;
pkent@elkgrovepd.org; jkearsing@elkgrovepd.org; rooney@pd.cityofsacramento.org;
linda@chaplaw.us; walterjhoppe@gmail.com; modfromhood@yahoo.com; alstonjoan@comcast.net;
ginny@greeneandhemly.com; rabercrombie@tfewines.com; pappalardo@mbkengineers.com;
msvls@cwo.com; jcline@elkgrovecity.org; portabellainteriordesign@yahoo.com;
saberin@frontiernet.net; peterwesleystone@gmail.com; giranch@frontiernet.net; virvitch@aol.com;
tim@timhodgson.us; redibble@aol.com; spammyrussell@gmail.com; michelle franusich@yahoo.com;
Hkhapp@aol.com; bob33berger@gmail.com; hardhead131@yahoo.com; deyoungliving@gmail.com;
office@woodsidehoa.com; kimberlyedwards00@comcast.net; seebogierun@aol.com;
javed.siddiqui@jtsengineering.com; carriec51@earthlink.net; Charhorseranch@aol.com;
Brian.Heiland@water.ca.gov; jeff@sactoflood.com; Dhenderson@esri.com; derek@larsenwurzel.com;
tferguson@nwhm.com; asadakhtar@csus.edu; wolmsted@comcast.net; ivan.gennis@gmail.com;
generalwelfare@surewest.com; jim@gillumco.com; hehillmann@comcast.net;
alexia.berlanda@dbiservices.com; gbwhitney@gmail.com; arvail@sbcglobal.net; Meiskmeis@lgc.org;
mace.ucdavis@gmail.com; curtis.alling@ascentenvironmental.com; Lgreene@airquality.org;
jwoods@lgc.org; katie@vgconsulting.org; ezapata@cityofsacrmento.org; Rob.Mead@comcast.net;
ajmace@ucdavis.edu; mmimanaheri@geiconsultants.com; chrisferrari@geiconsultants.com;
lance.egcitizen@gmail.com; meg.arnold@valleyvision.org; sdavis@golyon.com; 123her@citilink.net;
jkim@lgc.org; amanda@ejcw.org; colin@ejcw.org; wendi.wilkinson@cdfa.ca.gov;
dianekirk@frontiernet.net; awe@areawesteng.com; psphangureh@gmail.com; alain@allstate.com;
vihong@hotmail.com; doncald@hotmail.com; karymoore@icloud.com; Sandy. Holsopple@pcbs-
services.com; apsturm@ucdavis.edu; Clair.Davis@fortworthtexas.gov; rsetliff@cityofnapa.org;
93cobrarims@gmail.com; ruby.cornejo@ymail.com; liuyingxe@gmail.com; mzsueq81@aol.com;
dave@olsonconstructioninc.com; EdDavis@mbk.com; americasplumbing@msn.com;
Bhale3@gmail.com; chelsie@bjarcikins.com; loreenee@msn.com; Violetta.Corral@safecu.org;
casey@teamsia.com; gheisinger@financeofamerica.com; kimberly@fairwaynapa.com;
RonPeden@pedenproperties.com; cox@evelynacox.com; john@greyscale.llc; npavlit@hotmail.com;
message1189@gmail.com; ditsomen@gmail.com; mhamon@mrhamon.com; mmareka@gmail.com;
Christopher.X.Teng@kp.org; alex.martynovskiy@gmail.com; kevin@cmsplumbers.com;
ddtay38lor@gmail.com; cadams@ebiconsulting.com; paula@leland.com; ngan.stanley@gmail.com;
collin.dvc@gmail.com; angiely314@yahoo.com; ksmiley@farmersagent.com;
dianne@themarkinfamily.com; Jacobocito25@gmail.com; ruk239@aol.com; houseb101@gmail.com;
csaechao06@gmail.com; kat.marcil@gmail.com; vmihanovich@communitylinkcr.org
Cc: Chris Morrison; Brenna Howell; Gomez. Luisa; Trung Trinh; Redfern. Mike; Burns, Chelsie; Travis
Franklin; Flynn. MaryJo; Campbell. Jason; Mike Selling; Lofton. Jason; mgstein1@gmail.com; Saucier.
Melanie; Christopher Jordan; Elizabeth A. Ramos; Bill Darsie; robbiewerner@gmail.com; Amittoj Thandi;
Sanchez, Danilo; raularch2005@gmail.com; Paul Philley; Honey Walters; Matt Hertel; Paul Siebensohn;
upadhyayv@sacsewer.com; crawfordp@sacsewer.com; Jhudson@elkgrovepd.org;
sami.nall@water.ca.gov; victoria.lamar-haas@caloes.ca.gov; rodriguezl@SacCounty.NET;
wforrest@cityofgalt.org; abernardino@cityofgalt.org; swinkler@cityofgalt.org;
cferrari@geiconsultants.com; sheriff@sacsheriff.com
Subject: Sacramento County LHMP Update: HMPC Kickoff Meeting
```

When: Tuesday, September 15, 2020 1:30 PM-4:00 PM (UTC-08:00) Pacific Time (US & Canada).

Where: Virtual Zoom Meeting

ΑII,

On behalf of Sacramento County, you are being invited to a Zoom Meeting of the Hazard Mitigation Planning Committee (HMPC) to kick off the Sacramento County 2021 Local Hazard Mitigation Plan (LHMP) Update project. See project details in attached invite. Zoom meeting information is provided below.

Topic: Sacramento County LHMP Update: Kickoff Meeting Time: Sep 15, 2020 01:30 PM Pacific Time (US and Canada)

#### Join Zoom Meeting

https://us02web.zoom.us/j/83207958742?pwd=TVJoRHNuU2hkWis5SHhNZDZnK25Udz09

Meeting ID: 832 0795 8742

Passcode: 695737 One tap mobile

+16699006833,,83207958742#,,,,,0#,,695737# US (San Jose)

+12532158782,,83207958742#,,,,,0#,,695737# US (Tacoma)

#### Dial by your location

- +1 669 900 6833 US (San Jose)
- +1 253 215 8782 US (Tacoma)
- +1 346 248 7799 US (Houston)
- +1 929 205 6099 US (New York)
- +1 301 715 8592 US (Germantown)
- +1 312 626 6799 US (Chicago)

Meeting ID: 832 0795 8742

Passcode: 695737

Find your local number: <a href="https://us02web.zoom.us/u/kd6EqhYYUM">https://us02web.zoom.us/u/kd6EqhYYUM</a>

#### Kickoff Meeting Agenda

# PLACER COUNTY LOCAL HAZARD MITIGATION PLAN (LHMP) UPDATE HMPC (KICKOFF) MEETING #1 September 15, 2020

- 1. Introductions
- 2. Hazard Mitigation & the Disaster Mitigation Act Planning Requirements
- 3. The National Flood Insurance Program (NFIP) Community Rating System (CRS)
- 4. The Role of the Hazard Mitigation Planning Committee (HMPC)
- 5. Planning for Public Input
- 6. Coordinating with other Agencies
- 7. Hazard Identification
- 8. Schedule
- 9. Data Needs
- 10. Questions and Answers

## Kickoff Meeting Sign-in Sheets

Name/Title	Title	Department/Agency/ Affiliation
George Booth		Sacramento County DWR/Sacramento Water Agency
Amittoj Thandi	Engineering Services Support Manager	City of Elk Grove
Gilbert Cosio	Principal Engineer	MBK Engineers for RD 3 (North Delta RDs)
Daniel Bowers	Director of Emergency Management	City of Sacramento OEM
Jeanelle Gottlob	Emergency Manager	City of Sacramento
Vyoini Upadhyay	Associate Civil Engineer	Regional Sanitation District/ SASD Part of Sanitation Districts Agency
Scott Fujikawa	Senior Civil Engineer	Sacramento County Department of Airports
Todd Taylor	Associate Planner	Sacramento County Planning
Megan Floyd	Environmental Specialist	Sacramento County EMD
Dana Booth	Stormwater Quality Program Manager	Sacramento County
Silvia Reynoso	Water Resources Engineer	Cal DWR
Rod Rodriguez	Emergency Services Coordinator	Placer County OES
Dalia Fadl	Sr. Civil Engineer	City of Rancho Cordova
June Cowles		City of Rancho Cordova Planning Department
Ryan Neves	Senior Engineer	City of Folsom
Julie Lim	Sr. Staff Assistant	City of Sacramento Department of Utilities
John Lundgren	Sr. Planner	Sacramento County Planning Department
Ty Bailey	Battalion Chief	Sacramento Metro Fire District
Mike Snelling	Director of Public Works	City of Galt
Lauren Groves		City of Sacramento OEM
Tom Pasterski		SCWA
Paul Kent	Emergency Manager	City of Elk Grove
Lisa Deklinski		City of Sacramento Department of Utilities
Forrest Williams		SCWA
Travis Franklin		Elk Grove Water District
Jim Gillum		Resident/Gillum Consulting, Inc.
Heidi Hampton		Sacramento Sheriff's Office RMAC
Neal Joyce		City of Sacramento
Remi Mendoza		City of Sacramento Community Development Department
M.T. Lorenzo-Lee		Sacramento County Resident
Greta Soos	Assistant Planner	City of Sacramento Planning Department

Name/Title	Title	Department/Agency/ Affiliation
Mary Jo Flynn-Nevins		Sacramento County OES
Michael Redfern		Sacramento Area Sewer District
Shayan Rehmans		Sacramento County DWR
Jeff Werner		City of Elk Grove
Alan Haynes		NOAA/NWS/California Nevada River Forecast Center
Paul Siebensohn	Director of Field Operations	Rancho Murieta CSD
Emily Pappalardo		MBK Engineers
David Bolen		Sacramento County DWR
Shelly Jiang	Climate Change Coordinator	Sacramento Metropolitans Air Quality Management District
Lupe Rodriguez		Sacramento County Department of Transportation
Matt Hertel	Action Long Range Planning Manager	City of Sacramento
Liz Ramos		Kjeldsen, Sinnock & Neudeck, Inc
Mark Barcellos		Sacramento County Environmental Management Department
Piper Crawford		Regional Sanitation District
Tom Trexler		MBK Engineers
Steve White		Sacramento County Department of Transportation
Wendi Wilkinson	Senior Ag Env. Scientist	Home Owner Franklin Pond Area Elk Grove/ California Department of Agriculture
Gilbert Mendes		Home Owner Franklin Pond Area Elk Grove
Brenda Bongiorno		Sacramento County Public Works
Valeri Mihanovich	Director	Public/The Regional Center for Volunteerism- Hanson Sacramento AND Sacramento Region Voluntary Organizations Active in Disaster
Melanie Saucier		SAFCA
Heidi Huber		Sacramento County DWR
Melissa Wright	Senior Civil Engineer	Sacramento County Department of Transportation
Steve Nebozuk		Sacramento Regional County Sanitation District/ Sacramento Area Sewer District
Tina Anderson	Project Manager	MBK Engineers
Tim Kerr		American River Flood Control District
Brian Walker	Sr Engineer/Floodplain Manager	City of Roseville
Brian McCord	Director Operational Risk Management	California American Water

Name/Title	Title	Department/Agency/ Affiliation
Matthew Renfro	CivicSpark Fellow	Sacramento Metropolitan Air Quality Management District
Dawn Pimentel		Sacramento County DWR
Debbie Turner		Los Rios Community College District
Bill Forrest		City of Galt Public Works
Juanita Cano		Southgate Recreation and Park District
Kerry Schmitz		Sacramento County Water Agency
Rosa Millino	Senior Engineer	City of Sacramento
Keith Leech		Sacramento County DGS Fleet Service
Julia Coleman	Risk Management Specialist	Risk Management Los Rios College
Hunter Merritt	Public Involvement Specialist	USACE SPK Sacramento District
Bill Darsie		KSN Engineers, RD 2111,1601, 563
Glen Rickelton		Sacramento County Department of Airports
Connie Perkins	Senior Engineer	Central Valley Flood Protection Board and City of Sacramento Resident
Clair Davis	Floodplain and CRS Administrator	City of Fort Worth TX
Alexander Barba		Sacramento County DWR
Jeanine Foster	Project Manager	Foster Morrison Consulting
Chris Morrison	Lead Planner	Foster Morrison Consulting
Alan Vail	Managing Partner	Resident/VCS Consulting
Troy Bair	Deputy Fire Chief - Operations	Consumnes CSD Fire Department
Matt Demarco	Administrative Battalion Chief	Consumnes CSD Fire Department
Spencer Eberle		Resident Old North Sacramento/ ARFC District Board of Directors
Patrick Erwin		RDs 341 & 800/ Wagner & Bonsignore, Consulting Civil Engineers

#### **Risk Assessment Meeting**

#### Risk Assessment Meeting Invite to Planning Team, Stakeholders, and Public

From: Jeanine Foster < jeanine.foster@fostermorrison.com>

Sent: Monday, February 1, 2021 9:29 AM

**To:** Jeanine Foster; dmedema@citrusheights.net; CityClerk@citrusheights.net; citymanager@citrusheights.net; jwerner@elkgrovecity.org; athandi@elkgrovecity.org; jhudson@elkgrovepd.org; pkent@elkgrovepd.org; cbergson@cityofisleton.com; yvonne.zepeda@cityofisleton.com; publicworks@cityofisleton.com; dfadl@cityofranchocordova.org; astricker@cityofranchocordova.org; cabhar@cityofranchocordova.org; jcowles@cityofranchocordova.org; RMillino@cityofsacramento.org; njoyce@cityofsacramento.org; KSherfey@cityofsacramento.org; rmendoza@cityofsacramento.org; JMcCabe@cityofsacramento.org; KLai@cityofsacramento.org; ldeklinski@cityofsacramento.org; yrios@cityofsacramento.org; rec1146@aol.com; jgottlob@cityofsacramento.org; GSoos@cityofsacramento.org; DBowers@cityofsacramento.org; |groves@cityofsacramento.org; rneves@folsom.ca.us; bholm@folsom.ca.us; skrahn@folsom.ca.us; dnugen@folsom.ca.us; frodriguez@folsom.ca.us; ttrinh@cityofgalt.org; mclarkson@cityofgalt.org; mselling@cityofgalt.org; bforrest@cityofgalt.org; boothg@saccounty.net; rehmans@saccounty.net; bolend@saccounty.net; pimenteld@saccounty.net; gossr@saccounty.net; wrighta@saccounty.net; huberh@saccounty.net; johnsonm@saccounty.net; petersont@saccounty.net; boothd@saccounty.net; tamayod@saccounty.net; nspringer@saccount.net; schmitzk@saccounty.net; kernj@saccounty.net; pasterskit@saccounty.net; williamsf@saccounty.net; eckd@saccounty.net; flynnm@saccounty.net; ozorake@saccounty.net; carlsonr@saccounty.net; GomezLu@saccounty.net; mieled@saccounty.net; frazierk@sacsewer.com; moorest@sacsewer.com; nebozuks@sacsewer.com; upadhyayv@sacsewer.com; crawfordp@sacsewer.com; fujikawas@saccounty.net; willisc@saccounty.net; RickeltonG@saccounty.net; vicarir@saccounty.net; hinesk@saccounty.net; lil@saccounty.net; whitest@saccounty.net; wrightme@SacCounty.NET; bellase@saccounty.net; doanem@saccounty.net; lundgrenj@saccounty.net; smithtodd@saccounty.net; MOFFITTL@saccounty.net; taylorto@saccounty.net; rainsm@saccounty.net; goetzs@saccounty.net; SJiang@airquality.org; mrenfro@airquality.org; robinsonju@saccounty.net; jarno@airquality.org; jchan@airquality.org; ghelfip@saccounty.net; johnsonr@saccounty.net; BardiniG@saccounty.net; Wilcoxp@saccounty.net; acostad@saccounty.net; OlsonK@SacCounty.net; leechk@saccounty.net; johnsonp@saccounty.net; AalborgH@saccounty.net; CossioC@saccounty.net; FloydM@saccounty.net; MccoyK@saccounty.net; barcellosm@saccounty.net; KaridisD@saccounty.net; bongiornob@saccounty.net; SandovalA@saccounty.net; pwervin@wbecorp.com; rcwagner@wbecorp.com; cneudeck@ksninc.com; ssinnock@ksninc.com; GLabrie@dccengineering.net; daniel@kaydix.com; cosio@mbkengineers.com; tkerr@arfcd.org; kking@rd1000.org; MMadison@egwd.org; Brian.McCord@amwater.com; des@cpuc.ca.gov; karla.tejada@gswater.com; brandyn.hancocks@gswater.com; mhuot@sswd.org; debrasedwick@sbcglobal.net; chris@carmichaelwd.org; laura@carmichaelwd.org; customerservice@fowd.com; mmisenboym@fowd.com; rscott@chwd.org; custserv@chwd.org; jduran@orangevalewater.com; nwadmin@natomaswater.com; psiebensohn@ranchomurietacsd.com; kborders@fairoakspark.org; icano@southgaterecandpark.net; sfraher@acrpd.com; casentini.gregory@metrofire.ca.gov; teague.michael@metrofire.ca.gov; Johnson.maurice@metrofire.ca.gov; Bruce.robert@metrofire.ca.gov; Hein.Randall@metrofire.ca.gov; troybair@csdfire.com; mattdemarco@csdfire.com; michelle.mead@noaa.gov; alan.haynes@noaa.gov; jose.lara@caloes.ca.gov; megan.walton@caloes.ca.gov; Victoria.LaMar-Haas@CalOES.ca.gov; Lindsey.stanley@caloes.ca.gov; yrodrigu@placer.ca.gov; kathleen.ave@smud.org; sarah.staley@smud.org; Patrick.Durham@smud.org; sami.nall@water.ca.gov; kelly.soule@water.ca.gov; Anitra.Pawley@water.ca.gov; mlorenzo@water.ca.gov; emma.reed@fema.dhs.gov; xing.liu@fema.dhs.gov; Edith.Lohmann@fema.dhs.gov; zhamill@co.sutter.ca.us; WalkerBrian@Roseville.ca.us; Bruno.Costa@dot.ca.gov; Will.Schilling@dot.ca.gov; Hunter.Merritt@usace.army.mil;

Constance.PerkinsGutowsky@cvflood.ca.gov; melinda@floodassociation.net; vtgonis@chp.ca.gov; rojohnson@chp.ca.gov; dfdewaal@fbi.gov; gwgoodman@fightthebite.net; douglas.brim@yolocounty.org; klove@sacsheriff.com; sheriff@sacsheriff.com; gsaelee@SacSheriff.com; ccotten@SacSheriff.com; ewhite@elkgrovepd.org; bnoblett@elkgrovepd.org; ikearsing@elkgrovepd.org; rooney@pd.cityofsacramento.org; linda@chaplaw.us; walterjhoppe@gmail.com; modfromhood@yahoo.com; alstonjoan@comcast.net; ginny@greeneandhemly.com; rabercrombie@tfewines.com; pappalardo@mbkengineers.com; msvls@cwo.com; jcline@elkgrovecity.org; portabellainteriordesign@yahoo.com; saberin@frontiernet.net; peterwesleystone@gmail.com; giranch@frontiernet.net; virvitch@aol.com; tim@timhodgson.us; spammyrussell@gmail.com; michelle franusich@yahoo.com; Hkhapp@aol.com; bob33berger@gmail.com; hardhead131@yahoo.com; deyoungliving@gmail.com; office@woodsidehoa.com; kimberlyedwards00@comcast.net; seebogierun@aol.com; javed.siddiqui@jtsengineering.com; Charhorseranch@aol.com; Brian.Heiland@water.ca.gov; jeff@sactoflood.com; Dhenderson@esri.com; derek@larsenwurzel.com; wolmsted@comcast.net; ivan.gennis@gmail.com; jim@gillumco.com; gbwhitney@gmail.com; arvail@sbcglobal.net; mace.ucdavis@gmail.com; curtis.alling@ascentenvironmental.com; ezapata@cityofsacrmento.org; Rob.Mead@comcast.net; cferrari@geiconsultants.com; lance.egcitizen@gmail.com; meg.arnold@valleyvision.org; jkim@lgc.org; amanda@ejcw.org; colin@ejcw.org; wendi.wilkinson@cdfa.ca.gov; dianekirk@frontiernet.net; awe@areawesteng.com; psphangureh@gmail.com; alain@allstate.com; vihong@hotmail.com; doncald@hotmail.com; Sandy. Holsopple@pcbs-services.com; apsturm@ucdavis.edu; Clair. Davis@fortworthtexas.gov; rsetliff@cityofnapa.org; 93cobrarims@gmail.com; ruby.cornejo@ymail.com; mzsueq81@aol.com; dave@olsonconstructioninc.com; EdDavis@mbk.com; americasplumbing@msn.com; Bhale3@gmail.com; chelsie@bjarcikins.com; loreenee@msn.com; Violetta.Corral@safecu.org; casey@teamsia.com; gheisinger@financeofamerica.com; kimberly@fairwaynapa.com; RonPeden@pedenproperties.com; john@greyscale.llc; npavlit@hotmail.com; message1189@gmail.com; ditsomen@gmail.com; mhamon@mrhamon.com; mmareka@gmail.com; Christopher.X.Teng@kp.org; alex.martynovskiy@gmail.com; kevin@cmsplumbers.com; ddtay38lor@gmail.com; cadams@ebiconsulting.com; ngan.stanley@gmail.com; collin.dvc@gmail.com; angiely314@yahoo.com; dianne@themarkinfamily.com; Jacobocito25@gmail.com; ruk239@aol.com; houseb101@gmail.com; csaechao06@gmail.com; kat.marcil@gmail.com; vmihanovich@communitylinkcr.org; rodriguezl@saccounty.net; Silvia.reynoso@water.ca.gov; ilim@cityofsacramento.org; Bailey.ty@metrofire.ca.gov; tfranklin@egwd.org; hhampton@sacsheriff.com; mhertel@cityofsacramento.org; eramos@ksninc.com; anderson@mbkengineers.com; flweiland@yahoo.com; colemaj2@losrios.edu; toni.hoang@smud.org; kohl@cwo.com; spencer@spencereberle.com; redfernm@sacsewer.com; saccreeks@gmail.com; metrofirecert@gmail.com; tmonahan1947@yahoo.com Cc: Chris Morrison; Brenna Howell; Jennifer Larkin; Chris Nelson; Bassett. John; Atwal. Kamal; Poole, Mary; Brian Hensley; Sanchez, Danilo; Goulding, Aaron@CHP; Flynn. MaryJo; Michael Moncrief; Folena, Ramie; Saucier. Melanie; Robinson. Matthew; SAFCA. MAIL; Gary; Singer, Eric; Michelena, Nestor@CHP Subject: Sacramento County LHMP: Risk Assessment Meeting

**When:** Wednesday, February 17, 2021 2:30 PM-5:00 PM (UTC-07:00) Mountain Time (US & Canada). **Where:** https://us02web.zoom.us/j/81464669827?pwd=OVZQNmtGcCtReTBFUVhHZDlEcktSUT09

Sacramento County Hazard Mitigation Planning Committee:

You are invited to the HMPC Risk Assessment Meeting, our second planning committee meeting for the development of Sacramento County's Local Hazard Mitigation Plan (LHMP) Update. Many of you attended the planning committee kickoff meeting in September of 2020 which initiated the LHMP Update effort. Since then, the Foster Morrison team has been working to collect data to develop Chapter 4 of our LHMP, the Risk Assessment Chapter, and for development of the Jurisdictional Annexes to the LHMP.

This Risk Assessment Meeting will be held via Zoom on Wednesday, February 17 from 1:30 – 4:00 pm Pacific Time. During this meeting, we will be reviewing the risk assessment data developed to date and will be looking for your feedback in refining and adding to this in-process Risk Assessment Chapter. We will also be discussing jurisdictional participation and data still needed to inform the risk assessment for the Sacramento County LHMP Update.

Your ongoing participation is critical to the success of this project. Please let me know if you have any questions. See below for the Zoom meeting invite.

Thank you,

Jeanine Foster
Foster Morrison Consulting
(303) 717-7171

Join Zoom Meeting

https://us02web.zoom.us/j/81464669827?pwd=OVZQNmtGcCtReTBFUVhHZDlEcktSUT09

Meeting ID: 814 6466 9827

Passcode: 881395 One tap mobile

+16699006833,,81464669827#,,,,\*881395# US (San Jose)

+12532158782,,81464669827#,,,,\*881395# US (Tacoma)

#### Dial by your location

+1 669 900 6833 US (San Jose)

+1 253 215 8782 US (Tacoma)

+1 346 248 7799 US (Houston)

+1 929 205 6099 US (New York)

+1 301 715 8592 US (Washington DC)

+1 312 626 6799 US (Chicago)

Meeting ID: 814 6466 9827

Passcode: 881395

Find your local number: https://us02web.zoom.us/u/kedN00oJvU

#### Risk Assessment Meeting Agenda

## Sacramento County Local Hazard Mitigation Plan (LHMP) Update Risk Assessment Meeting: February 17, 2021

- 1. Introductions
- 2. Status of the DMA Planning Process
- 3. Review of Risk Assessment
- 4. Critical Facility Data Overview (Sacramento County OES)
- 5. Open Discussion and Input on the Risk Assessment (Handout)
- 6. Questions

## Risk Assessment Meeting Sign in Sheets

Name/Title	Title	Department/Agency/ Affiliation
George Booth		Sacramento County DWR/ Sac County Water Agency
Amittoj Thandi	Engineering Services Support Manager	City of Elk Grove
Gilbert Cosio	Principal Engineer	MBK Engineers for RD 3 (North Delta RDs)
Jeanelle Gottlob	Emergency Manager	Jenelle Gottlob
Vyomini Upadhyay	Associate Civil Engineer	Regional Sanitation District/ SASD Part of Sanitation Districts Agency
Todd Taylor	Associate Planner	Sacramento County Planning
Dalia Fadl	Sr. Civil Engineer	City of Rancho Cordova
June Cowles		City of Rancho Cordova Planning Department
Ryan Neves	Senior Engineer	City of Folsom
John Lundgren	Sr. Planner	Sacramento County Planning Department
Ty Bailey	Battalion Chief	Sacramento Metro Fire District
Tom Pasterski		SCWA
Jim Gillum		Resident/Gillum Consulting, Inc.
Neal Joyce	DOU Supervising Engineer	City of Sacramento Department of Utilities
Remi Mendoza		City of Sacramento Community Development Department
Greta Soos	Assistant Planner	City of Sacramento Planning Department
Michael Redfern		Sacramento Area Sewer District
Jeff Werner		City of Elk Grove
Emily Pappalardo		MBK Engineers
David Bolen		Sacramento County DWR
Shelly Jiang	Climate Change Coordinator	Sacramento Metropolitans Air Quality Management District
Liz Ramos		Kjeldsen, Sinnock & Neudeck, Inc
Piper Crawford		Regional Sanitation District
Steve White		Sacramento County Department of Transportation
Wendi Wilkinson	Senior Ag Env. Scientist	Home Owner Franklin Pond Area Elk Grove/ California Department of Agriculture
Heidi Huber		Sacramento County DWR
Tina Anderson	Project Manager	MBK Engineers
Tim Kerr		American River Flood Control District
Brian McCord	Director Operational Risk Management	California American Water

Name/Title	Title	Department/Agency/ Affiliation
Dawn Pimentel		Sacramento County DWR
Bill Forrest		City of Galt Public Works
Juanita Cano		Southgate Recreation and Park District
Kerry Schmitz		Sacramento County Water Agency
Rosa Millino	Senior Engineer	City of Sacramento
Keith Leech		Sacramento County DGS Fleet Service
Julia Coleman	Risk Management Specialist	Risk Management Los Rios College
Hunter Merritt	Public Involvement Specialist	USACE SPK Sacramento District
Bill Darsie		KSN Engineers, RD 2111,1601, 563
Glen Rickelton		Sacramento County Department of Airports
Connie Perkins	Senior Engineer	City of Sacramento Resident/ State CRS Coordinator
Clair Davis	Floodplain and CRS Administrator	City of Fort Worth TX
Jeanine Foster	Project Manager	Foster Morrison Consulting
Chris Morrison	Lead Planner	Foster Morrison Consulting
Matt Demarco	Administrative Battalion Chief	Consumnes CSD Fire Department
Spencer Eberle		Resident Old North Sacramento/ ARFC District Board of Directors
Patrick Erwin		RDs 341 & 800/ Wagner & Bonsignore, Consulting Civil Engineers
Charles Bergstrom		City of Isleton; cbergson@cityofisleton.com
Saira Nisha		Public
Derek DeWaal		FBI; dfdewaal@fbi.gov
Jamie Hudson		City of Elk Grove Emergency Management jhudson@elkgrovepd.org
Anne Del Core		Resident of Sierra Oaks Vista; annedelcore@gmial.com
Ann Kohl		AA Sierra Branch Committee; kohlvista@cwo.com
Linda Ford		Resident/Metro Fire CERT ;metrofirecert@gmail.com
Holly Brown		Resident/SacRegion VOAD HandsOn Sacramento; hbrown@communitylinkcr.org
Rebecca Scott		Citrus Heights Water District; rscott@chwd.org
Matt Hawkins	Emergency Manager	Sacramento County OES; hawkinsm@sacoes.org
Mike Johnson		Sacramento County DWR; johnsonm@saccounty.net
Nestor Michelena		California Highway Patrol
Megan LeRoy		KSN Engineers; mleroy@ksninc.com
Anitra Pawley	Program Manager	In-Delta Investments, Division of Multibenefits CA DWR; ??
Brian Hensley		Citrus Heights Water District; bhensley@chwd.org

Name/Title	Title	Department/Agency/ Affiliation
Mika Guevarra	Emergency Volunteer	Sacramento Region BOAD HandsOn Sacramento; mguevarra@communitylinkcr.org
Levi Warr		CA DWR; levi.warr@water.ca.gov
Tom Monahan		Public; tmonahan1947@yahoo.com
Lu Li	Principal Civil Engineer	Sacramento County DOT; lil@saccounty.net
Dirk Medema		City of Citrus Heights; dmedema@citrusheights.net
Eric Singer	Assistant Planner	City of Citrus Heights; esinger@citrusheights.net
Kamal Atwal	Principal Civil Engineer	Sacramento County DOT O&M atwalk@saccounty.net
Christen Bennett		Sacramento County Water Agency; bennettchr@saccounty.net
Derek Larson	Principal	Larsen Wurzel & Associates; derek@larsenwurzel.com
Michael Moncrief	Principal	MBK Engineers; moncrief@mbkengineers.com
Michael Doane		Sacramento Regional Parks; doane@saccounty.net
David Bolland		Bolland and Associates; Dave_bolland@outlook.com

#### **Mitigation Strategy Meetings**

#### Mitigation Strategy Meetings Invite to Planning Team, Stakeholders, and Public

From: Jeanine Foster < jeanine.foster@fostermorrison.com>

Sent: Tuesday, March 9, 2021 4:51 PM

To: Jeanine Foster; dmedema@citrusheights.net; CityClerk@citrusheights.net; citymanager@citrusheights.net; jwerner@elkgrovecity.org; athandi@elkgrovecity.org; jhudson@elkgrovepd.org; cbergson@cityofisleton.com; yvonne.zepeda@cityofisleton.com; publicworks@cityofisleton.com; dfadl@cityofranchocordova.org; astricker@cityofranchocordova.org; cabhar@cityofranchocordova.org; jcowles@cityofranchocordova.org; RMillino@cityofsacramento.org; njoyce@cityofsacramento.org; KSherfey@cityofsacramento.org; rmendoza@cityofsacramento.org; JMcCabe@cityofsacramento.org; KLai@cityofsacramento.org; Ideklinski@cityofsacramento.org; yrios@cityofsacramento.org; rec1146@aol.com; jgottlob@cityofsacramento.org; GSoos@cityofsacramento.org; DBowers@cityofsacramento.org; lgroves@cityofsacramento.org; rneves@folsom.ca.us; bholm@folsom.ca.us; skrahn@folsom.ca.us; dnugen@folsom.ca.us; frodriguez@folsom.ca.us; ttrinh@cityofgalt.org; mclarkson@cityofgalt.org; mselling@cityofgalt.org; bforrest@cityofgalt.org; boothg@saccounty.net; rehmans@saccounty.net; bolend@saccounty.net; pimenteld@saccounty.net; gossr@saccounty.net; wrighta@saccounty.net; huberh@saccounty.net; johnsonm@saccounty.net; petersont@saccounty.net; boothd@saccounty.net; tamayod@saccounty.net; nspringer@saccount.net; schmitzk@saccounty.net; kernj@saccounty.net; pasterskit@saccounty.net; williamsf@saccounty.net; eckd@saccounty.net; flynnm@saccounty.net; ozorake@saccounty.net; carlsonr@saccounty.net; GomezLu@saccounty.net; mieled@saccounty.net; frazierk@sacsewer.com; moorest@sacsewer.com; nebozuks@sacsewer.com; upadhyayv@sacsewer.com; crawfordp@sacsewer.com; fujikawas@saccounty.net; willisc@saccounty.net; RickeltonG@saccounty.net; vicarir@saccounty.net; hinesk@saccounty.net; lil@saccountv.net: whitest@saccountv.net: wrightme@SacCountv.NET: bellase@saccountv.net: doanem@saccounty.net; lundgrenj@saccounty.net; smithtodd@saccounty.net; MOFFITTL@saccounty.net; taylorto@saccounty.net; rainsm@saccounty.net; goetzs@saccounty.net; SJiang@airquality.org; mrenfro@airquality.org; robinsonju@airquality.org; jarno@airquality.org; jchan@airquality.org; ghelfip@saccounty.net; johnsonr@saccounty.net; BardiniG@saccounty.net; Wilcoxp@saccounty.net; acostad@saccounty.net; OlsonK@SacCounty.net; leechk@saccounty.net; johnsonp@saccounty.net; AalborgH@saccounty.net; CossioC@saccounty.net; FloydM@saccounty.net; MccoyK@saccounty.net; barcellosm@saccounty.net; KaridisD@saccounty.net; bongiornob@saccounty.net; SandovalA@saccounty.net; pwervin@wbecorp.com; rcwagner@wbecorp.com; cneudeck@ksninc.com; ssinnock@ksninc.com; GLabrie@dccengineering.net; daniel@kaydix.com; cosio@mbkengineers.com; tkerr@arfcd.org; kking@rd1000.org; MMadison@egwd.org; Brian.McCord@amwater.com; des@cpuc.ca.gov; karla.tejada@gswater.com; brandyn.hancocks@gswater.com; mhuot@sswd.org; debrasedwick@sbcglobal.net; chris@carmichaelwd.org; laura@carmichaelwd.org; customerservice@fowd.com; mmisenboym@fowd.com; rscott@chwd.org; custserv@chwd.org; jduran@orangevalewater.com; nwadmin@natomaswater.com; psiebensohn@ranchomurietacsd.com; kborders@fairoakspark.org; jcano@southgaterecandpark.net; sfraher@acrpd.com; teague.michael@metrofire.ca.gov; Johnson.maurice@metrofire.ca.gov; Bruce.robert@metrofire.ca.gov; Hein.Randall@metrofire.ca.gov; troybair@csdfire.com; mattdemarco@csdfire.com; michelle.mead@noaa.gov; alan.haynes@noaa.gov; jose.lara@caloes.ca.gov; megan.walton@caloes.ca.gov; Victoria.LaMar-Haas@CalOES.ca.gov; Lindsey.stanley@caloes.ca.gov; yrodrigu@placer.ca.gov; kathleen.ave@smud.org; sarah.staley@smud.org; Patrick.Durham@smud.org; sami.nall@water.ca.gov; kelly.soule@water.ca.gov; Anitra.Pawley@water.ca.gov; mlorenzo@water.ca.gov; emma.reed@fema.dhs.gov; xing.liu@fema.dhs.gov; Edith.Lohmann@fema.dhs.gov; zhamill@co.sutter.ca.us; WalkerBrian@Roseville.ca.us; Bruno.Costa@dot.ca.gov; Will.Schilling@dot.ca.gov; Hunter.Merritt@usace.army.mil;

Constance.PerkinsGutowsky@cvflood.ca.gov; melinda@floodassociation.net; vtgonis@chp.ca.gov; rojohnson@chp.ca.gov; dfdewaal@fbi.gov; gwgoodman@fightthebite.net; douglas.brim@yolocounty.org; klove@sacsheriff.com; sheriff@sacsheriff.com; gsaelee@SacSheriff.com; ccotten@SacSheriff.com; ewhite@elkgrovepd.org; jkearsing@elkgrovepd.org; rooney@pd.cityofsacramento.org; linda@chaplaw.us; walterjhoppe@gmail.com; modfromhood@yahoo.com; alstonjoan@comcast.net; ginny@greeneandhemly.com; pappalardo@mbkengineers.com; msvls@cwo.com; portabellainteriordesign@yahoo.com; saberin@frontiernet.net; peterwesleystone@gmail.com; giranch@frontiernet.net; virvitch@aol.com; tim@timhodgson.us; spammyrussell@gmail.com; michelle\_franusich@yahoo.com; Hkhapp@aol.com; bob33berger@gmail.com; hardhead131@yahoo.com; deyoungliving@gmail.com; office@woodsidehoa.com; kimberlyedwards00@comcast.net; seebogierun@aol.com; javed.siddiqui@jtsengineering.com; Charhorseranch@aol.com; Brian.Heiland@water.ca.gov; jeff@sactoflood.com; Dhenderson@esri.com; derek@larsenwurzel.com; wolmsted@comcast.net; ivan.gennis@gmail.com; jim@gillumco.com; gbwhitney@gmail.com; arvail@sbcglobal.net; mace.ucdavis@gmail.com; curtis.alling@ascentenvironmental.com; ezapata@cityofsacrmento.org; Rob.Mead@comcast.net; cferrari@geiconsultants.com; lance.egcitizen@gmail.com; meg.arnold@valleyvision.org; jkim@lgc.org; amanda@ejcw.org; colin@ejcw.org; wendi.wilkinson@cdfa.ca.gov; dianekirk@frontiernet.net; awe@areawesteng.com; psphangureh@gmail.com; alain@allstate.com; vihong@hotmail.com; doncald@hotmail.com; Sandy. Holsopple@pcbs-services.com; apsturm@ucdavis.edu; Clair. Davis@fortworthtexas.gov; rsetliff@cityofnapa.org; 93cobrarims@gmail.com; ruby.cornejo@ymail.com; mzsueg81@aol.com; dave@olsonconstructioninc.com; EdDavis@mbk.com; americasplumbing@msn.com; Bhale3@gmail.com; loreenee@msn.com; Violetta.Corral@safecu.org; casey@teamsia.com; gheisinger@financeofamerica.com; kimberly@fairwaynapa.com; RonPeden@pedenproperties.com; john@greyscale.llc; npavlit@hotmail.com; message1189@gmail.com; ditsomen@gmail.com; mhamon@mrhamon.com; mmareka@gmail.com; Christopher.X.Teng@kp.org; alex.martynovskiy@gmail.com; kevin@cmsplumbers.com; ddtay38lor@gmail.com; cadams@ebiconsulting.com; ngan.stanley@gmail.com; collin.dvc@gmail.com; angiely314@yahoo.com; dianne@themarkinfamily.com; Jacobocito25@gmail.com; ruk239@aol.com; houseb101@gmail.com; csaechao06@gmail.com; kat.marcil@gmail.com; vmihanovich@communitylinkcr.org; rodriguezl@saccounty.net; Silvia.reynoso@water.ca.gov; jlim@cityofsacramento.org; Bailey.ty@metrofire.ca.gov; tfranklin@egwd.org; hhampton@sacsheriff.com; mhertel@cityofsacramento.org; eramos@ksninc.com; anderson@mbkengineers.com; flweiland@yahoo.com; colemaj2@losrios.edu; toni.hoang@smud.org; kohl@cwo.com; spencer@spencereberle.com; steberle1@hotmail.com; redfernm@sacsewer.com; saccreeks@gmail.com; metrofirecert@gmail.com; tmonahan1947@yahoo.com; esinger@citrusheights.net; rfolena@sacsheriff.com; florescj@saccounty.net; kcusano@folsom.ca.us; feliperodriguez@csdfire.com; hbrown@communitylinkcr.org; mguevarra@communitylinkcr.org Cc: Chris Morrison; Brenna Howell; Warr, Levi@DWR; Jennifer Holden; Jim Gillum; Flynn. MaryJo; Jamie McKinley; Gary; Jennifer Larkin; SAFCA. MAIL Subject: Sacramento County LHMP Update: Mitigation Strategy Goals Meeting

When: Wednesday, March 24, 2021 2:30 PM-4:30 PM (UTC-07:00) Mountain Time (US & Canada).

Where: https://us02web.zoom.us/j/87806660168?pwd=RVYrYlVTT1lWdjNORk1MSFBTN2djUT09

All,

You are invited to the Mitigation Strategy Meetings (HMPC #3 & #4) for the 2021 Sacramento County LHMP Update:

Mitigation Strategy Meeting: Goals - March 24 (Wednesday) 1:30-3:30 Pacific Time. During this first meeting, we will be updating the 2016 LHMP Goals and Objectives.

Mitigation Strategy Meeting: Actions/Projects — March 30 (Tuesday) 1:30-4:00 Pacific Time. During this second meeting, we will be identifying potential mitigation actions and projects for reducing Sacramento County's and all Participating Jurisdiction's risk and vulnerability to priority hazards and disasters.

#### These are the two most important meetings for this LHMP Update Project!

Zoom Meeting Information for the March 24<sup>th</sup> Meeting is included below. A separate invite will be sent for the meeting on March 30<sup>th</sup>. A handout for the meetings will be provided via email prior to our first meeting.

Let me know if anyone has questions. Thanks,

Jeanine Foster
Foster Morrison Consulting
(303) 717-7171

#### Join Zoom Meeting for March 24th Meeting:

https://us02web.zoom.us/j/87806660168?pwd=RVYrYlVTT1lWdjNORk1MSFBTN2djUT09

Meeting ID: 878 0666 0168

Passcode: 012399 One tap mobile

+13462487799,,87806660168#,,,,\*012399# US (Houston)

+16699006833,,87806660168#,,,,\*012399# US (San Jose)

#### Dial by your location

+1 346 248 7799 US (Houston)

+1 669 900 6833 US (San Jose)

+1 253 215 8782 US (Tacoma)

+1 312 626 6799 US (Chicago)

+1 929 205 6099 US (New York)

+1 301 715 8592 US (Washington DC)

Meeting ID: 878 0666 0168

Passcode: 012399

Find your local number: https://us02web.zoom.us/u/ksXF09LAB

#### Mitigation Strategy Meeting Agenda

## Sacramento County Local Hazard Mitigation Plan (LHMP) Update Mitigation Strategy Meetings March 24<sup>th</sup> and March 30<sup>th</sup>, 2021

#### HMPC Meeting #2:

- 7. Introductions
- 8. LHMP Project Status and Next Steps/Timeline
- 9. Priority Hazards Review
- 10. Develop Plan Goals and Objectives
- 11. Introduction to HMPC Meeting #4: Mitigation Alternatives/Actions/Projects

#### HMPC Meeting #3:

- 12. Introductions
- 13. Review Mitigation Categories and Selection Criteria
- 14. Brainstorming of Mitigation Alternatives/Actions/Projects by Hazard
- 15. Review of Voting Process for Prioritization of Mitigation Projects
- 16. Questions

## Mitigation Strategy Meeting Sign in Sheets – March 24th

Name/Title	Title	Department/Agency/ Affiliation	
George Booth		Sacramento County DWR/ Sac County Water Agency	
Amittoj Thandi	Engineering Services Support Manager	City of Elk Grove	
Gilbert Cosio	Principal Engineer	MBK Engineers for RD 3 (North Delta RDs)	
Jeanelle Gottlob	Emergency Manager	Jenelle Gottlob	
Vyomini Upadhyay	Associate Civil Engineer	Regional Sanitation District/ SASD Part of Sanitation Districts Agency	
Todd Taylor	Associate Planner	Sacramento County Planning	
Dalia Fadl	Sr. Civil Engineer	City of Rancho Cordova	
June Cowles		City of Rancho Cordova Planning Department	
Ryan Neves	Senior Engineer	City of Folsom	
John Lundgren	Sr. Planner	Sacramento County Planning Department	
Ty Bailey	Battalion Chief	Sacramento Metro Fire District	
Jim Gillum		Public/Gillum Consulting, Inc.	
Remi Mendoza		City of Sacramento Community Development Department	
M.T. Lorenzo-Lee		Sacramento County Resident	
Greta Soos	Assistant Planner	City of Sacramento Planning Department	
Michael Redfern		Sacramento Area Sewer District	
Emily Pappalardo		MBK Engineers	
David Bolen		Sacramento County DWR	
Liz Ramos		Kjeldsen, Sinnock & Neudeck, Inc	
Piper Crawford		Regional Sanitation District	
Steve White		Sacramento County Department of Transportation	
Wendi Wilkinson	Senior Ag Env. Scientist	Home Owner Franklin Pond Area Elk Grove/ California Department of Agriculture	
Gilbert Mendes		Home Owner Franklin Pond Area Elk Grove	
Valeri Mihanovich	Director	Public/The Regional Center for Volunteerism- Hanson Sacramento AND Sacramento Region Voluntary Organizations Active in Disaster	
Melanie Saucier		SAFCA	
Heidi Huber		Sacramento County DWR	
Tim Kerr		American River Flood Control District	
Brian McCord	Director Operational Risk Management	California American Water	

Name/Title	Title	Department/Agency/ Affiliation	
Dawn Pimentel		Sacramento County DWR	
Chris Neudeck		KSN Engineering/ cneudeck@ksninc.com	
Brenna Howell		Howell Consulting	
Debbie Turner		Los Rios Community College District	
Bill Forrest		City of Galt Public Works	
Juanita Cano		Southgate Recreation and Park District	
Rosa Millino	Senior Engineer	City of Sacramento	
Keith Leech		Sacramento County DGS Fleet Service	
Julia Coleman	Risk Management Specialist	Risk Management Los Rios College	
Glen Rickelton		Sacramento County Department of Airports	
Jeanine Foster	Project Manager	Foster Morrison Consulting	
Chris Morrison	Lead Planner	Foster Morrison Consulting	
Matt DeMarco	Administrative Battalion Chief	Consumnes CSD Fire Department	
Spencer Eberle		Resident Old North Sacramento/ ARFC District Board of Directors	
Patrick Erwin		RDs 341 & 800/ Wagner & Bonsignore, Consulting Civil Engineers	
Charles Bergstrom		City of Isleton; cbergson@cityofisleton.com	
Jamie Hudson		City of Elk Grove Emergency Management jhudson@elkgrovepd.org	
Linda Ford		Resident/Metro Fire CERT ;metrofirecert@gmail.com	
Holly Brown		Resident/SacRegion VOAD HandsOn Sacramento; hbrown@communitylinkcr.org	
Rebecca Scott		Citrus Heights Water District; rscott@chwd.org	
Matt Hawkins	Emergency Manager	Sacramento County OES; hawkinsm@sacoes.org	
Megan LeRoy		KSN Engineers; mleroy@ksninc.com	
Mika Guevarra	Emergency Volunteer	Resident/Sacramento Region BOAD HandsOn Sacramento; mguevarra@communitylinkcr.org	
Levi Warr		CA DWR; levi.warr@water.ca.gov	
Tom Monahan		Public; tmonahan1947@yahoo.com	
Derek Larson	Principal	Public/ Larsen Wurzel & Associates; derek@larsenwurzel.com	
Michael Doane		Sacramento Regional Parks; doane@saccounty.net	
Victoria LaMar-Haas		Cal OES, Program Manager, Local Hazard Mitigation Planning	
Ben Ashby		CHP East Sacramento Area	
Jason D'Alessio		Sacramento County OES	
Megan Walton		Cal OES Recovery	

Name/Title	Title	Department/Agency/ Affiliation
Angelina Wu		City of Sacramento
Toni Hoang		SMUD
Jamie McKinley		City of Sacramento; jmckinley@cityofsacramento.org

## Mitigation Strategy Meeting Sign in Sheets – March 30th

Name/Title	Title	Department/Agency/ Affiliation	
George Booth		Sacramento County DWR/ Sac County Water Agency	
Amittoj Thandi	Engineering Services Support Manager	City of Elk Grove	
Gilbert Cosio	Principal Engineer	MBK Engineers for RD 3 (North Delta RDs)	
Jeanelle Gottlob	Emergency Manager	Jenelle Gottlob	
Vyomini Upadhyay	Associate Civil Engineer	Regional Sanitation District/ SASD Part of Sanitation Districts Agency	
Todd Taylor	Associate Planner	Sacramento County Planning	
Dalia Fadl	Sr. Civil Engineer	City of Rancho Cordova	
June Cowles		City of Rancho Cordova Planning Department	
John Lundgren	Sr. Planner	Sacramento County Planning Department	
Ty Bailey	Battalion Chief	Sacramento Metro Fire District	
Remi Mendoza		City of Sacramento Community Development Department	
M.T. Lorenzo-Lee		Sacramento County Resident	
Greta Soos	Assistant Planner	City of Sacramento Planning Department	
Michael Redfern		Sacramento Area Sewer District	
Emily Pappalardo		MBK Engineers	
Liz Ramos		Kjeldsen, Sinnock & Neudeck, Inc	
Piper Crawford		Regional Sanitation District	
Steve White		Sacramento County Department of Transportation	
Wendi Wilkinson	Senior Ag Env. Scientist	Home Owner Franklin Pond Area Elk Grove/ California Department of Agriculture	
Gilbert Mendes		Home Owner Franklin Pond Area Elk Grove	
Valeri Mihanovich	Director	Public/The Regional Center for Volunteerism- Hanson Sacramento AND Sacramento Region Voluntary Organizations Active in Disaster	
Melanie Saucier		SAFCA	
Heidi Huber		Sacramento County DWR	

Name/Title	Title	Department/Agency/ Affiliation	
Tim Kerr		American River Flood Control District	
Dawn Pimentel		Sacramento County DWR	
Chris Neudeck		KSN Engineering/ cneudeck@ksninc.com	
Eric Singer		City of Citrus Heights Planning Division	
Debbie Turner		Los Rios Community College District	
Bill Forrest		City of Galt Public Works	
Juanita Cano		Southgate Recreation and Park District	
Rosa Millino	Senior Engineer	City of Sacramento	
Keith Leech		Sacramento County DGS Fleet Service	
Julia Coleman	Risk Management Specialist	Risk Management Los Rios College	
Connie Perkins	Senior Engineer	City of Sacramento Resident/ State CRS Coordinator	
Jeanine Foster	Project Manager	Foster Morrison Consulting	
Chris Morrison	Lead Planner	Foster Morrison Consulting	
Spencer Eberle		Resident Old North Sacramento/ ARFC District Board of Directors	
Patrick Erwin		RDs 341 & 800/ Wagner & Bonsignore, Consulting Civil Engineers	
Charles Bergstrom		City of Isleton; cbergson@cityofisleton.com	
Jamie Hudson		City of Elk Grove Emergency Management jhudson@elkgrovepd.org	
Linda Ford		Resident/Metro Fire CERT ;metrofirecert@gmail.com	
Holly Brown		Resident/SacRegion VOAD HandsOn Sacramen hbrown@communitylinkcr.org	
Rebecca Scott		Citrus Heights Water District; rscott@chwd.org	
Matt Hawkins	Emergency Manager	Sacramento County OES; hawkinsm@sacoes.org	
Megan LeRoy		KSN Engineers; mleroy@ksninc.com	
Mika Guevarra	Emergency Volunteer	Sacramento Region BOAD HandsOn Sacramento; mguevarra@communitylinkcr.org	
Levi Warr		CA DWR; levi.warr@water.ca.gov	
Tom Monahan		Public; tmonahan1947@yahoo.com	
Derek Larson	Principal	Public/ Larsen Wurzel & Associates; derek@larsenwurzel.com	
Michael Doane		Sacramento Regional Parks; doane@saccounty.net	
Mary Jo Nevins		Sacramento County OES	
Neal Joyce	Supervising Engineer	City of Sacramento DOU njoyce@cityofsacramento.org	

Name/Title	Title	Department/Agency/ Affiliation
David Bolen		Sacramento County DWR/SCWA bolend@saccounty.net
Jamie Arno		Sac Metro Air District jarno@airquality.org
Jason D'Alessio		Sacramento County OES
Bill Sessa		Woodside Homeowners Association
Mark Cherry		Sacramento Sheriff's Office mcherry@sacsheriff.com
Patrick Ji	Water Quality Engineer	City of Sacramento
Israel Tamiru	Jr. Engineer	City of Sacramento DOU itamiru@cityofsacramento.org
Raymond Kong		City of Sacramento DOU rkong@cityofsacramento.org
Toni Hoang		SMUD
Jamie McKinley		City of Sacramento; jmckinley@cityofsacramento.org

#### Final HMPC Meeting

#### Final Team Meeting Invite to Planning Team, Stakeholders, and Public

From: Jeanine Foster < jeanine.foster@fostermorrison.com>

Sent: Tuesday, July 13, 2021 3:49 PM

To: Jeanine Foster; dmedema@citrusheights.net; CityClerk@citrusheights.net; citymanager@citrusheights.net; jwerner@elkgrovecity.org; athandi@elkgrovecity.org; jhudson@elkgrovepd.org; cbergson@cityofisleton.com; yvonne.zepeda@cityofisleton.com; publicworks@cityofisleton.com; dfadl@cityofranchocordova.org; astricker@cityofranchocordova.org; cabhar@cityofranchocordova.org; jcowles@cityofranchocordova.org; RMillino@cityofsacramento.org; njoyce@cityofsacramento.org; KSherfey@cityofsacramento.org; rmendoza@cityofsacramento.org; JMcCabe@cityofsacramento.org; KLai@cityofsacramento.org; Ideklinski@cityofsacramento.org; yrios@cityofsacramento.org; rec1146@aol.com; jgottlob@cityofsacramento.org; GSoos@cityofsacramento.org; DBowers@cityofsacramento.org; lgroves@cityofsacramento.org; rneves@folsom.ca.us; bholm@folsom.ca.us; skrahn@folsom.ca.us; dnugen@folsom.ca.us; frodriguez@folsom.ca.us; ttrinh@cityofgalt.org; mclarkson@cityofgalt.org; mselling@cityofgalt.org; bforrest@cityofgalt.org; boothg@saccounty.net; rehmans@saccounty.net; bolend@saccounty.net; pimenteld@saccounty.net; gossr@saccounty.net; wrighta@saccounty.net; huberh@saccounty.net; johnsonm@saccounty.net; petersont@saccounty.net; boothd@saccounty.net; tamayod@saccounty.net; nspringer@saccount.net; schmitzk@saccounty.net; kernj@saccounty.net; pasterskit@saccounty.net; williamsf@saccounty.net; eckd@saccounty.net; flynnm@saccounty.net; ozorake@saccounty.net; carlsonr@saccounty.net; GomezLu@saccounty.net; mieled@saccounty.net; frazierk@sacsewer.com; moorest@sacsewer.com; nebozuks@sacsewer.com; upadhyayv@sacsewer.com; crawfordp@sacsewer.com; fujikawas@saccounty.net; willisc@saccounty.net; RickeltonG@saccounty.net; vicarir@saccounty.net; hinesk@saccounty.net; lil@saccounty.net; whitest@saccounty.net; wrightme@SacCounty.NET; bellase@saccounty.net; doanem@saccounty.net; lundgrenj@saccounty.net; smithtodd@saccounty.net; MOFFITTL@saccountv.net: taylorto@saccountv.net: rainsm@saccountv.net: goetzs@saccountv.net: SJiang@airquality.org; mrenfro@airquality.org; robinsonju@airquality.org; jarno@airquality.org; jchan@airquality.org; ghelfip@saccounty.net; johnsonr@saccounty.net; BardiniG@saccounty.net; Wilcoxp@saccounty.net; acostad@saccounty.net; OlsonK@SacCounty.net; leechk@saccounty.net; johnsonp@saccounty.net; AalborgH@saccounty.net; CossioC@saccounty.net; FloydM@saccounty.net; MccoyK@saccounty.net; barcellosm@saccounty.net; KaridisD@saccounty.net; bongiornob@saccounty.net; SandovalA@saccounty.net; pwervin@wbecorp.com; rcwagner@wbecorp.com; cneudeck@ksninc.com; ssinnock@ksninc.com; G Labrie@dccengineering.net; daniel@kaydix.com; cosio@mbkengineers.com; tkerr@arfcd.org; kking@rd1000.org; MMadison@egwd.org; Brian.McCord@amwater.com; des@cpuc.ca.gov; karla.tejada@gswater.com; brandyn.hancocks@gswater.com; mhuot@sswd.org; debrasedwick@sbcglobal.net; chris@carmichaelwd.org; laura@carmichaelwd.org; customerservice@fowd.com; mmisenboym@fowd.com; rscott@chwd.org; jduran@orangevalewater.com; nwadmin@natomaswater.com; psiebensohn@ranchomurietacsd.com; kborders@fairoakspark.org; jcano@southgaterecandpark.net; sfraher@acrpd.com; teague.michael@metrofire.ca.gov; Johnson.maurice@metrofire.ca.gov; Bruce.robert@metrofire.ca.gov; Hein.Randall@metrofire.ca.gov; troybair@csdfire.com; mattdemarco@csdfire.com; michelle.mead@noaa.gov; alan.haynes@noaa.gov; megan.walton@caloes.ca.gov; Victoria.LaMar-Haas@CalOES.ca.gov; Lindsey.stanley@caloes.ca.gov; yrodrigu@placer.ca.gov; kathleen.ave@smud.org; sarah.staley@smud.org; Patrick.Durham@smud.org; sami.nall@water.ca.gov; kelly.soule@water.ca.gov; Anitra.Pawley@water.ca.gov; mlorenzo@water.ca.gov; emma.reed@fema.dhs.gov; xing.liu@fema.dhs.gov; Edith.Lohmann@fema.dhs.gov; zhamill@co.sutter.ca.us; WalkerBrian@Roseville.ca.us; Bruno.Costa@dot.ca.gov; Will.Schilling@dot.ca.gov; Hunter.Merritt@usace.army.mil; Constance.PerkinsGutowsky@cvflood.ca.gov; melinda@floodassociation.net; vtgonis@chp.ca.gov;

dfdewaal@fbi.gov; gwgoodman@fightthebite.net; douglas.brim@yolocounty.org; klove@sacsheriff.com; sheriff@sacsheriff.com; gsaelee@SacSheriff.com; ccotten@SacSheriff.com; ewhite@elkgrovepd.org; jkearsing@elkgrovepd.org; rooney@pd.cityofsacramento.org; linda@chaplaw.us; walterjhoppe@gmail.com; modfromhood@yahoo.com; alstonjoan@comcast.net; ginny@greeneandhemly.com; pappalardo@mbkengineers.com; msvls@cwo.com; portabellainteriordesign@yahoo.com; saberin@frontiernet.net; peterwesleystone@gmail.com; giranch@frontiernet.net; virvitch@aol.com; tim@timhodgson.us; spammyrussell@gmail.com; michelle\_franusich@yahoo.com; Hkhapp@aol.com; bob33berger@gmail.com; hardhead131@yahoo.com; deyoungliving@gmail.com; office@woodsidehoa.com; kimberlyedwards00@comcast.net; seebogierun@aol.com; javed.siddiqui@jtsengineering.com; Charhorseranch@aol.com; Brian.Heiland@water.ca.gov; Dhenderson@esri.com; derek@larsenwurzel.com; wolmsted@comcast.net; ivan.gennis@gmail.com; jim@gillumco.com; gbwhitney@gmail.com; arvail@sbcglobal.net; mace.ucdavis@gmail.com; curtis.alling@ascentenvironmental.com; ezapata@cityofsacrmento.org; Rob.Mead@comcast.net; cferrari@geiconsultants.com; lance.egcitizen@gmail.com; meg.arnold@valleyvision.org; jkim@lgc.org; amanda@ejcw.org; colin@ejcw.org; wendi.wilkinson@cdfa.ca.gov; dianekirk@frontiernet.net; awe@areawesteng.com; psphangureh@gmail.com; alain@allstate.com; vihong@hotmail.com; doncald@hotmail.com; Sandy. Holsopple@pcbs-services.com; apsturm@ucdavis.edu; Clair.Davis@fortworthtexas.gov; rsetliff@cityofnapa.org; 93cobrarims@gmail.com; ruby.cornejo@ymail.com; mzsueq81@aol.com; dave@olsonconstructioninc.com; EdDavis@mbk.com; americasplumbing@msn.com; Bhale3@gmail.com; loreenee@msn.com; Violetta.Corral@safecu.org; casey@teamsia.com; gheisinger@financeofamerica.com; kimberly@fairwaynapa.com; RonPeden@pedenproperties.com; john@greyscale.llc; npavlit@hotmail.com; message1189@gmail.com; mhamon@mrhamon.com; mmareka@gmail.com; Christopher.X.Teng@kp.org; alex.martynovskiy@gmail.com; kevin@cmsplumbers.com; ddtay38lor@gmail.com; cadams@ebiconsulting.com; ngan.stanley@gmail.com; angiely314@yahoo.com; dianne@themarkinfamily.com; Jacobocito25@gmail.com; ruk239@aol.com; houseb101@gmail.com; csaechao06@gmail.com; kat.marcil@gmail.com; vmihanovich@communitylinkcr.org; rodriguezl@saccounty.net; Silvia.reynoso@water.ca.gov; Bailey.ty@metrofire.ca.gov; tfranklin@egwd.org; hhampton@sacsheriff.com; mhertel@cityofsacramento.org; eramos@ksninc.com; anderson@mbkengineers.com; flweiland@yahoo.com; colemaj2@losrios.edu; toni.hoang@smud.org; kohl@cwo.com; spencer@spencereberle.com; steberle1@hotmail.com; redfernm@sacsewer.com; saccreeks@gmail.com; metrofirecert@gmail.com; tmonahan1947@yahoo.com; esinger@citrusheights.net; florescj@saccounty.net; kcusano@folsom.ca.us; feliperodriguez@csdfire.com; hbrown@communitylinkcr.org; mguevarra@communitylinkcr.org; HawkinsM@SacOES.Org; bsessa1064@aol.com; BMaynard@chp.ca.gov; rdas@cityofsacramento.org Cc: Chris Morrison; Brenna Howell; Cave, Regina; Flynn. MaryJo; Saucier. Melanie; Jennifer Larkin Subject: Sacramento County LHMP Update: Final HMPC Meeting When: Wednesday, August 4, 2021 10:00 AM-12:00 PM (UTC-07:00) Mountain Time (US & Canada). Where: https://us02web.zoom.us/j/81491279503?pwd=SE8yR2ZBMmFnWUU5Z0xNdi9FYVB2UT09

Jeanine Foster is inviting you to a scheduled Zoom meeting.

#### FINAL HMPC ZOOM MEETING INFO:

Topic: Sacramento County LHMP Update: Final HMPC Meeting Time: Aug 4, 2021 9:00 – 11:00 AM Pacific Time (US and Canada)

#### Join Zoom Meeting

https://us02web.zoom.us/j/81491279503?pwd=SE8yR2ZBMmFnWUU5Z0xNdi9FYVB2UT09

Meeting ID: 814 9127 9503

Passcode: 529795 One tap mobile

+16699006833,,81491279503#,,,,\*529795# US(San Jose) +12532158782,,81491279503#,,,,\*529795# US(Tacoma)

#### Dial by your location

+1 669 900 6833 US (San Jose)

+1 253 215 8782 US (Tacoma)

+1 346 248 7799 US (Houston)

+1 929 205 6099 US (New York)

+1 301 715 8592 US (Washington DC)

+1 312 626 6799 US (Chicago)

Meeting ID: 814 9127 9503

Passcode: 529795

Find your local number: <a href="https://us02web.zoom.us/u/kchs9hJLKa">https://us02web.zoom.us/u/kchs9hJLKa</a>

#### Final HMPC Meeting Agenda

# AGENDA Sacramento County Local Hazard Mitigation Plan (LHMP) Update Final Meeting August 4, 2021

- 1. Introductions
- 2. Status of the LHMP Update Process
- 3. Addressing Public Comments
- 4. Summary of Changes in Sacramento County Planning Area Vulnerabilities/ Mitigation Priorities
- 5. Final Input: Data/Projects
- 6. Next Steps

## Final Team Meeting Sign in Sheet

Name/Title	Title	Department/Agency/ Affiliation	
George Booth		Sacramento County DWR/ Sac County Water Agency	
Gilbert Cosio	Principal Engineer	MBK Engineers for RD 3 (North Delta RDs)	
Lauren Groves		City of Sac OEM (for Jeanelle Gottlob) lgroves@cityofsacramento.org	
Lisa Barsdale		Sac Metro Fire, (Barsdale.lisa@metrofire.ca.gov	
Orlando Olivas		Sacramento County Dept. of Airports (for Glen Rickelton	
Todd Taylor	Associate Planner	Sacramento County Planning	
Dalia Fadl	Sr. Civil Engineer	City of Rancho Cordova	
Ryan Neves	Senior Engineer	City of Folsom	
John Lundgren	Sr. Planner	Sacramento County Planning Department	
Ty Bailey	Battalion Chief	Sacramento Metro Fire District	
Jim Gillum		Public/Gillum Consulting, Inc.	
Daniel Bowers	Sac OEM Director	dbowers@cityofsacramento.org	
Remi Mendoza		City of Sacramento Community Development Department	
Rosa Millino	Senior Engineer	City of Sacramento	
Greta Soos	Assistant Planner	City of Sacramento Planning Department	
Michael Redfern		Sacramento Area Sewer District	
Emily Pappalardo		MBK Engineers	
David Bolen		Sacramento County DWR	
Liz Ramos	Kjeldsen, Sinnock & Neudeck, Inc	(Representing Deadhorse, Tyler and Twitchell	
Piper Crawford		Regional Sanitation District	
Barb McGowan	DCC Engineering	BALMD (RDs 317, 407, 2607) BMcGowan@dcceng.net	
Steve White		Sacramento County Department of Transportation	
Wendi Wilkinson	Senior Ag Env. Scientist	Home Owner Franklin Pond Area Elk Grove/ California Department of Agriculture	
Gilbert Mendes		Home Owner Franklin Pond Area Elk Grove	
Heidi Huber		Sacramento County DWR	
Tim Kerr		American River Flood Control District	
Dawn Pimentel		Sacramento County DWR	
Ken Cusano	Fire Chief	Folsom Fire Department	
Bill Forrest		City of Galt Public Works	

Name/Title	Title	Department/Agency/ Affiliation	
Hunter Merritt	Social Scientist	USACE Institute for Water Resources hunter.merritt@usace.army.mil	
Julia Coleman	Risk Management Specialist	Risk Management Los Rios College	
Jeanine Foster	Project Manager	Foster Morrison Consulting	
Chris Morrison	Lead Planner	Foster Morrison Consulting	
Matt DeMarco	Administrative Battalion Chief	Consumnes CSD Fire Department	
Spencer Eberle		Resident Old North Sacramento/ ARFC District Board of Directors	
Patrick Erwin		RDs 341 & 800/ Wagner & Bonsignore, Consulting Civil Engineers	
Regina Cave		City of Citrus Heights rcave@citrusheights.net	
Jamie Hudson		City of Elk Grove Emergency Management jhudson@elkgrovepd.org	
Rebecca Scott		Citrus Heights Water District; rscott@chwd.org	
Sylvia Reynoso	DOU Supervising Engineer	City of Sacramento	
Michael Doane		Sacramento Regional Parks; doane@saccounty.net	
Mary Jo Nevins		Sacramento County OES	
Brandon Mitchell		Sacramento County Water Resources mitchellbr@saccounty.net	

## A.2 Sacramento County Step 2: Involve the Public

Multiple efforts were made to engage the public during the creation of this plan, including direct outreach efforts such as phone calls, emails, direct mailings, and face-to-face meetings, in addition to the broader outreach efforts such as e-newsletters, website postings, newspaper advertisements and articles, and leveraging other community events to communicate and invite participation in the LHMP Update project. A key element of public participation is including members of the public and other public-type stakeholders (at 50% participation) on the Hazard Mitigation Planning Committee.

## a) List of Hazard Mitigation Planning Committee (HMPC) Members and Public Members to the HMPC

The HMPC, comprising key county, city, special district, and other government and stakeholder representatives and the public, developed the plan with leadership from the County OES and facilitation by Foster Morrison. This list of HMPC members is shown in Section A.1.c of this Appendix.

In addition to the HMPC, a Steering Committee to the HMPC was established to help guide LHMP development, including the CRS components of floodplain management planning and the overall development of the LHMP. The Steering Committee is comprised of key representatives from the County and the City of Sacramento as the two CRS communities and includes non-local government and public representatives. The non-local government members of the Steering Committee (citizens and other outside stakeholders) represent more than 50% representation of the committee for the Steering Committee.

Table A-2 Sacramento County LHMP Steering Committee to the Hazard Mitigation Planning Committee

Community/ Representative	Department/Organization	County/ City	Public/ Resident	Stakeholder	# Meetings
Sacramento Count	y				
George Booth	Sacramento County Department of Water Resources	X			5
John Lundgren	Sacramento County Office of Planning and Environmental Review	X			5
City of Sacramento			,		
Rosa Millino	Community Development Department Planning Division,	X			5
Remi Mendoza	Development Services Department/ Regulatory Compliance	X			5
Public Representat	ives				
Wendy Wilkinson	Home Owner Franklin Pond Area, Elk Grove		X	X	5
Gilbert Mendes	Home Owner Franklin Pond Area, Elk Grove		X		4
Spencer Eberle	Resident – Old North Sacramento		X		5

Community/ Representative	Department/Organization	County/ City	Public/ Resident	Stakeholder	# Meetings
Holly Brown	Resident/Hands On Sacramento		X	X	3
Jim Gillum	Resident/Gillum Consulting		X		4
Connie Perkins	City of Sacramento Resident		X	X	3
Maria Lorenzo-Lee	Resident Pocket Area		X	X	3
Mike Guevarra	Resident/Hands On Sacramento		X	X	3
Tom Monahan	Public		X		3
Derek Lawson	Public		X		3
Valerie Mihanovich	Public/Hands On Sacramento		X	X	3
Linda Ford	Resident/ Metro Fire Cert				3

#### b) and c) Public Meetings

In addition to a paid advertisement in the local newspaper, the Sacramento Gazette, for public participation, notices of meetings were sent directly to all persons on the HMPC contact list and also to other agency and key stakeholders with an interest in the Sacramento County Planning Area, as well as through other social media outreach efforts. The majority of these people reside in Sacramento County or in surrounding communities. The formal public meetings for this project are summarized in the following table.

Meeting Type	Meeting Topic	Meeting Date	Meeting Locations
Early Public Meeting	1) Intro to DMA, CRS and mitigation planning 2) 2021 LHMP Update Process	September 15, 2020	Zoom Meeting
Final Public Meeting	1)Presentation of Draft LHMP and solicitation of public and stakeholder comments	August 3, 2021	Zoom Meeting

#### Paid Ad for Early Meeting





770 L St., Suite 950 Sacramento, CA 95814-3361 (916) 567-9654 • SacGazette.com

SAC COUNTY WATER RESOURCES ATTN: MATT ROBINSON 827 7TH ST., ROOM 301 SACRAMENTO CA 95814

SEE ATTACHED COPY OF PUBLISHED NOTICE

FILING STAMP

Proof of Publication (C.C.P. §2015.5)

State of California )
County of Sacramento )
BE AWARE, BE PREPARED

(92167)

I am a citizen of the United States; I am over the age of 18 years. I am the principal clerk of THE SACRAMENTO GAZETTE, a community newspaper printed and published in the English language, and adjudged to be a Newspaper of General Circulation for the City and County of Sacramento by the Sacramento County Superior Court on August 12, 1997. That the notice, of which the annexed is a printed copy, has been published in each regular and entire issue of THE SACRAMENTO GAZETTE and not in any supplement thereof on the following date(s), to wit:

09-11-20

Executed on: 09-11-2020 at Sacramento, California

I certify under penalty of perjury that the foregoing is true and correct:

Signature

(916) 567-9654

SacGazette.com | Faceback | Instagram | Twitter )

GAZETTE MEDIA CO., ILC





770 L St., Suite 950 Sacramento, CA 95814-3361 (916) 567-9654 • SacGazette.com

SAC COUNTY WATER RESOURCES ATTN: MATT ROBINSON 827 7TH ST., ROOM 301 SACRAMENTO CA 95814



Sacramento County 2021 Local Hazard Mitigation Plan Update HELP YOUR COMMUNITY BE HAZARD-READY!

Sacramento County with its cities and numerous special districts will be updating the Local Hazard. Mitigation Plan (LHMP) looking at the risk of floods, drought, wildfires, severe weather, and other natural hazards of concern to the County. While hazards such as these cannot be prevented, a Hazard Mitigation Plan forms the foundation for a community's long-term strategy to reduce disaster losses. A FEMA-approved Hazard Mitigation Plan allows agencies to apply for pre- and post-disaster mitigation grant funding. In addition, this LHMP Update provides for lower costs of flood insurance premiums, through the National Flood Insurance Program's (NFIP) Community Rating System (CRS), to residents of Sacramento County and City of Sacramento, as the two CRS communities.

You are invited. Sacramento County is seeking members of the public to participate on our Hazard Mitigation Planning Committee (HMPC) for this LHMP Update. No background or expertise is required. We encourage attendance and participation from the general public at our upcoming Planning Committee and Public Meetings to kick off the project; please select the time and location that works best for you:

Planning Committee Virtual Meeting September 15, 2020 (Tuesday) 1:30 - 4:00 pm Public Information Virtual Meeting September 15, 2020 (Tuesday) 6:00 – 7:30 pm

For more information and to obtain the Zoom link for the meetings, please visit our LHMP webpage at www.StormReady.org

#### Early Public Meeting Agenda

## SACRAMENTO COUNTY LOCAL HAZARD MITIGATION PLAN (LHMP) PUBLIC MEETING #1 SEPTEMBER 15, 2020

- 1. Introductions
- 2. Hazard Mitigation & the Disaster Mitigation Act Planning Requirements
- 3. Hazard Identification and Profiles
- 4. Schedule
- 5. Questions and Answers

## Early Public Meeting -Sign-in Sheet

Name/Title	Title	Department/Agency/ Affiliation	
George Booth		Sacramento County DWR	
Wendi Wilkinson	Senior Ag Env. Scientist	Homeowner Franklin Pond Area Elk Grove/ California Department of Agriculture	
Gilbert Mendes		Homeowner Franklin Pond Area	
Dirk Medema		City of Citrus Heights	
Linda Ford		Metro Fire CERT	
M. T Lorenzo-Lee		Resident Pocket Area	
Spencer Eberle		Resident of Old North Sacramento	
Jillian Powell		Resident	
Jeanine Foster	Project Manager	Foster Morrison Consulting	
Chris Morrison	Lead Planner	Foster Morrison Consulting	

Subscribe Today!
The Sacramento Gazette
Call: (916) 567-9654



## Sacramento County Invites Comments on their 2021 Local Hazard Mitigation Plan Update!

## HELP YOUR COMMUNITY BE HAZARD-READY!

Sacramento County with its cities and numerous special districts is updating the Local Hazard Mitigation Plan (LHMP) looking at the risk of floods, drought, wildfires, severe weather, and other natural hazards of concern to the County. While hazards such as these cannot be prevented, a Hazard Mitigation Plan forms the foundation for a community's long-term strategy to reduce disaster losses. A FEMA-approved Hazard Mitigation Plan allows agencies to apply for pre- and post-disaster mitigation grant funding. In addition, this LHMP Update provides for lower costs of flood insurance premiums, through the National Flood Insurance Program's (NFIP) Community Rating System (CRS), to residents of Sacramento County and City of Sacramento, as the two CRS communities.

Public Review Draft: A Public Review Draft of the 2021 LHMP Update is available online (pdf format) at: www.stormready.org. It is also available (in printed copy) at the following locations Arcade Library, 2443 Marconi Avenue, Sacramento CA 95821, Hours: Tues – Sat 10 am to 6 pm (closed Sun and Mon).

Email comments by August 13th to: Jeanine.foster@fostermorrison.com

Public and Planning Committee Meetings: We encourage attendance and participation from the public at our upcoming virtual (Zoom) public and planning committee meetings on the Draft LHMP. Please select the time and location that works best for you:

August 3, 2021 (Tuesday) Public Meeting 5:30 - 7:00 pm August 4, 2021 (Wednesday)
Planning Committee Meeting 9:00 - 11:00 am

For Zoom Call in information:

Please visit our LHMP webpage at www.StormReady.org.

For more information:

Contact George Booth at boothg@sacounty.net or call (916) 874-6484.

Ad#: 95228 - Pub: 07-23-21 07-30-21

#### Final Public Meeting - Public Agenda

#### **AGENDA**

# Sacramento County Local Hazard Mitigation Plan (LHMP) Update Final Public Meeting August 3, 2021

- 1. Introductions
- 2. Status of the LHMP Update Process
- 3. Addressing Public Comments
- 4. Summary of Changes in Sacramento County Planning Area Vulnerabilities/ Mitigation Priorities
- 5. Public: Data/Projects
- 6. Next Steps

## Final Public Meeting Sign in Sheet

Name/Title	Department/Agency/Affiliation
George Booth	Sacramento County DWR
Spencer Eberle	Resident of Old North Sacramento
Chris Morrison	Foster Morrison Consulting
Jeanine Foster	Foster Morrison Consulting

## (d) Other Public Outreach Efforts

Effort	Description	
Sacramento County LHMP Update Website	Information on the Plan update process and location of documents, and final HMPC and public meeting locations were posted on the County website. This website also included a link to the Survey. See StormReady.com	
Public Outreach Flyer for Kickoff Meeting	An initial public outreach flyer was developed for the initial public and planning team kick off meetings and to use throughout the project as outreach materials.	
September 1, 2020 Sacramento County Social Media Posts	Social media message on Twitter and Facebook advertising the LHMP Project Kickoff. They all link back to the StormReady webpage where more information on the LHMP Update project can be found.	
September 4, 2020 Sacramento County Social Media Posts	Social media messages were posted on Twitter and Facebook advertising the LHMP Project Kickoff. They all link back to the StormReady webpage where more information on the LHMP Update project can be found.	
September 8, 2020 Sacramento County Social Media Posts	Social media messages were posted on Twitter and Facebook advertising the LHMP Project Kickoff. They all link back to the StormReady webpage where more information on the LHMP Update project can be found.	
September 13, 2020 Sacramento County Social Media Posts	Social media messages were posted on Twitter and Facebook advertising the LHMP Project Kickoff. They all link back to the StormReady webpage where more information on the LHMP Update project can be found.	
September 15, 2020 Sacramento County online Ad	Online (Sacramento County website) Ad posted the day of the LHMP Kickoff Meetings advertising the LHMP Project and the Public and HMPC Kickoff Meetings.	
October 2020 – September 2021 LHMP Hazard Survey	A public survey was posted on the County's website inviting the public to comment on how prepared both the County and individuals are for a possible natural disaster, including flood events.	
December 1, 2020 Sacramento County Social Media Posts	Social media messages were posted on Twitter and Facebook advertising the LHMP Hazard Survey. They all link back to the Survey as posted on the StormReady County webpage	
February 16, 2021 Sacramento County Social Media Posts	Social media messages were posted on Twitter and Facebook advertising the LHMP Hazard Survey. They all link back to the Survey as posted on the StormReady County webpage	
February 17, 2021 Sacramento County Social Media Posts	Social media messages were posted on Twitter and Facebook advertising the LHMP Hazard Survey. They all link back to the Survey as posted on the StormReady County webpage	

Effort	Description
November 2020 – August 2021 Digital Ads for Survey promotion	Digital ads were developed that ran through the County's Entercom radio contract. The messages appear once a week as it's mixed in with County Storm Ready ads. The link goes to the survey. These digital ads are geo-located and target various areas of the County at different times. The ads ran once a week.
December 20-27, 2020 Comcast Commercial for Survey promotion	A commercial was developed in both English and Spanish that ran on numerous channels throughout Sacramento County advertising the LHMP Update Survey and directing them to the StormReady.com website. The commercial appeared on 30 different channels, in 8 different areas/zones in the County and ran 840 times.
Public Outreach Flyer for the Final Public and HMPC meetings and how to submit comments on the Draft Plan	A Public Outreach Flyer was developed to advertise the final Public and HMPC Meetings and to solicit input on the Draft LHMP prior to finalization and submittal to Cal OES and FEMA.
July 28, 2021 Sacramento County Social Media Posts	Social media messages were posted on Twitter and Facebook advertising the LHMP Project final Public and HMPC meetings and how to review and provide comment on the Draft LHMP. They all link back to the StormReady webpage where the Public Review Draft Plan and more information on the LHMP Update project can be found.
August 2, 2021 Sacramento County Social Media Posts	Social media messages were posted on Twitter and Facebook advertising the LHMP Project final Public and HMPC meetings and how to review and provide comment on the Draft LHMP. They all link back to the StormReady webpage where the Public Review Draft Plan and more information on the LHMP Update project can be found.
August 3, 2021 Sacramento County Social Media Posts	Social media messages were posted on Twitter and Facebook advertising the LHMP Project final Public and HMPC meetings and how to review and provide comment on the Draft LHMP. They all link back to the StormReady webpage where the Public Review Draft Plan and more information on the LHMP Update project can be found.
Public Outreach at Sacramento County Public Library, Downtown (Arcade) Location	The County placed the draft plan in the reference section at the Sacramento County Public Library, Downtown (Arcade) location. Invitations were placed on social media, the County website, and as part of the advertisements for public meetings to let the public know that the documents were there for review and input as well as in electronic format on the LHMP website.

#### Sacramento County LHMP Update Website



Date captured: 9/18/2020



Date captured 9/16/2020



## Help Reduce Disaster Losses in Your Community by Participating in the Sacramento County Local Hazard Mitigation Plan Update

Sacramento County is developing a Local Hazard Mitigation Plan (LHMP) Update to their 2016 plan. The purpose of this LHMP Update is to assess risk to natural hazards, implement actions to reduce future losses, and maintain eligibility for federal mitigation funds in accordance with the Disaster Mitigation Act of 2000. Partners in this planning effort include the incorporated communities of the City of Sacramento, Citrus Heights, Elk Grove, Folsom, Galt, Isleton, and Rancho Cordova and many special districts throughout the County.

#### What is Hazard Mitigation?

Hazard mitigation means any action taken to reduce or eliminate the long-term risk to human life and property from natural hazards.

#### Why is Natural Hazard Mitigation Important?

Most people who live or work in Sacramento County have been affected by natural hazards in one way or another. Sacramento County and its residents are vulnerable to a variety of hazards including floods, levee failure, drought, wildfire, and other severe weather events.

The rising costs associated with disaster response and recovery have focused the attention of federal, state, and local governments on addressing natural hazards before they occur. Obviously, torrential rains and floods cannot always be prevented from occurring. Planning for natural hazards and implementing mitigation measures, however, can reduce the impact of such events when they do occur. Emergency response and recovery costs; property damage; personal injury and loss of life; and the overall economic and social impact on the community can all be reduced, and in some instances eliminated through natural hazard mitigation.

#### Hazard Mitigation Plan and Plan Update Process

After securing Federal Emergency Management Agency (FEMA) mitigation grant funding, Sacramento County is using the funds to support an update of the 2016 LHMP. This LHMP Update is being developed by a Hazard Mitigation Planning Committee (HMPC) comprised of representatives from various County and City departments; neighboring jurisdictions; key federal, state, and local agency stakeholders; and the public.

The plan will address an updated list of hazards, will assess the likely impacts of these hazards to the people and assets of the Sacramento County planning area, and will also establish updated goals and prioritize projects to reduce the impacts of future disasters on people and property as well as to critical facilities and infrastructure.

Another benefit of mitigation planning is that it can also help lessen the cost of flood insurance to the residents of Sacramento County and the City of Sacramento through FEMA's National Flood Insurance Program's (NFIP) Community Rating System.

#### National Flood Insurance Program's Community Rating System

The National Flood Insurance Program's (NFIP) Community Rating System (CRS) is a voluntary incentive program that recognizes and encourages community floodplain management activities that exceed the minimum NFIP requirements. As a result, flood insurance premium rates are discounted to reflect the reduced flood risk resulting from the community actions in meeting the goals of the CRS Program. The reduction in flood insurance premium rates is provided according to a community's CRS classification. Sacramento County and the City of Sacramento are currently both a CRS Class 2, which provides up to a 40 percent discount on flood insurance premiums for those located within the special flood hazard area (SFHA). Participation by these communities in CRS results in over \$2.8 million in annual savings to area residents on the cost of their flood insurance premiums.

#### Opportunities for Input

Members of the community have a very important role in this process. Planning Committee and Public Meetings will be held throughout the plan development process starting fall 2020 through summer of 2021. All interested stakeholders and members of the public are welcome to attend either of these meetings.

A draft of the LHMP Update will also be available late spring 2021 for review and comment by the public and all interested stakeholders on the County website and in select public libraries.

For more information on this project and how you can get involved, go to www.**StormReady.org** or click here: <a href="https://waterresources.saccounty.net/stormready/Pages/Local-Hazard-Mitigation-Plan-2017-Update.aspx">https://waterresources.saccounty.net/stormready/Pages/Local-Hazard-Mitigation-Plan-2017-Update.aspx</a>

If you have questions or for additional information, please contact the following individuals:

George Booth	Jeanine Foster
Sacramento County Department of Water Resources	Foster Morrison Consulting Ltd.
Boothg@saccounty.net	jeanine.foster@fostermorrison.com

#### Sacramento County Social Media Posts - September 1, 2020



#### Sacramento County Department of Water Resources

Published by Hootsuite ② · September 1, 2020 · §

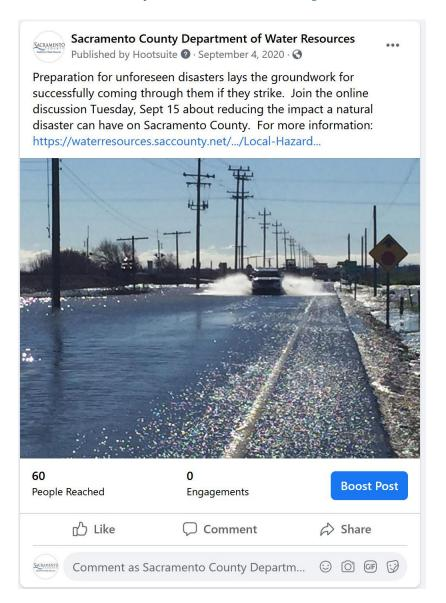
Help develop the County plan to reduce future impacts natural disasters can have on your community. Join the September 15, online public discussion on the 2021 Local Hazard Mitigation Plan. For more information on how you can be part of the solution:

https://waterresources.saccounty.net/.../Local-Hazard...

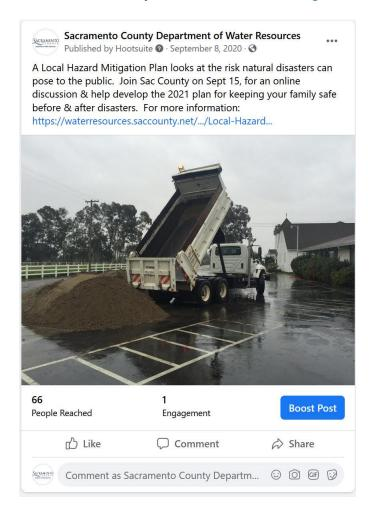


<b>75</b> People Reached	<b>4</b> Engagements	Boost Post
<u>r</u> ∆ Like	Comment Comment	⇔ Share

#### Sacramento County Social Media Posts - September 4, 2020



#### Sacramento County Social Media Posts - September 8, 2020



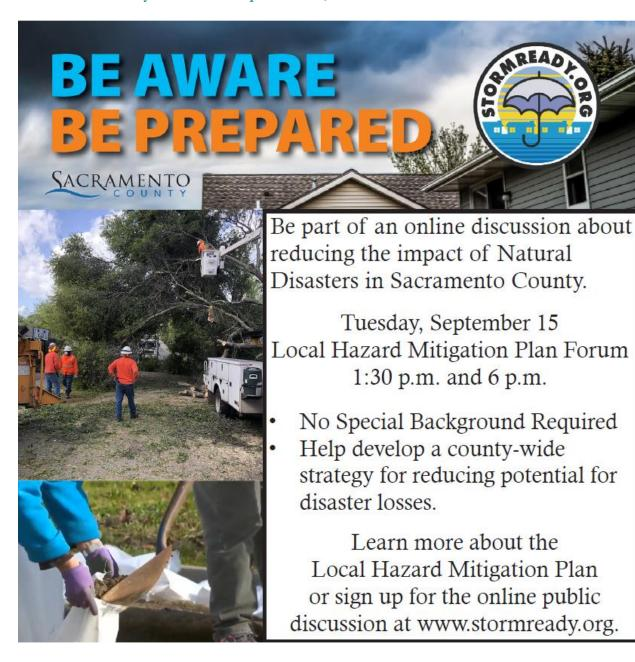
## Sacramento County Social Media Posts - September 13, 2020



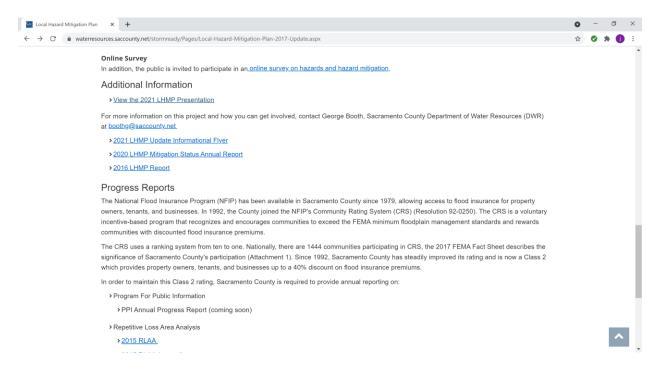
Sac County needs you for an online discussion Tuesday, September 15 about reducing the impact a natural disaster can have on your community. Be part of a County-wide Local Hazard Mitigation forum. For more information: https://waterresources.saccounty.net/.../Local-Hazard



•

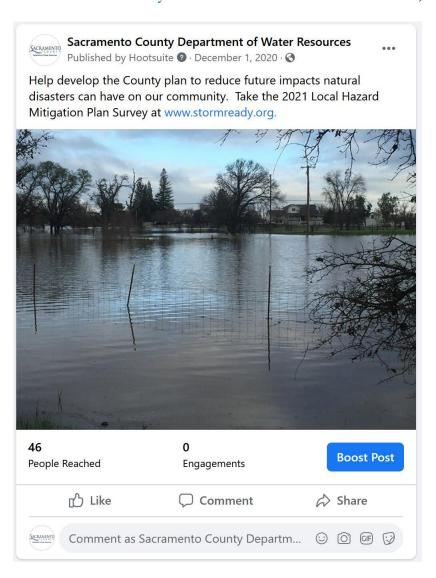


#### Sacramento County LHMP Survey - Posted from October 2020 - September 2021

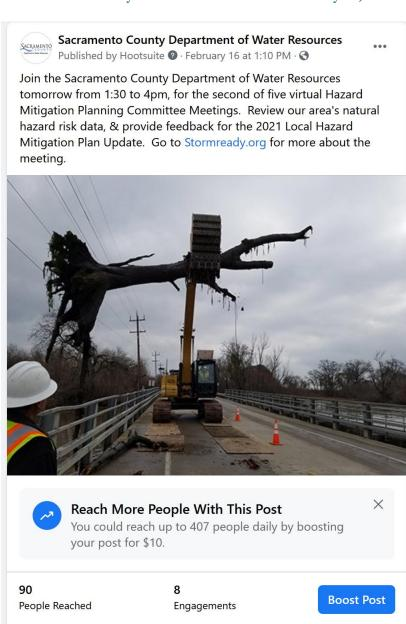


Date captured: 9/29/2021

#### LHMP Hazard Survey Social Media Outreach - December 1, 2020



#### Sacramento County Social Media Posts - February 16, 2021



1 Comment

0 2

#### Sacramento County Social Media Posts - February 17, 2021



Join us today @ 1:30pm for our second virtual Hazard Mitigation Planning Committee Meetings. Review the natural hazard risk data, & offer feedback for the 2021 Local Hazard Mitigation Plan Update. Go to Stormready.org & click Local Hazard Mitigation Plan Conference Call.





25 People Reached **2** Engagements

Boost Post

#### Sacramento County Digital Ads for Survey Promotion - November 2020 - August 2021

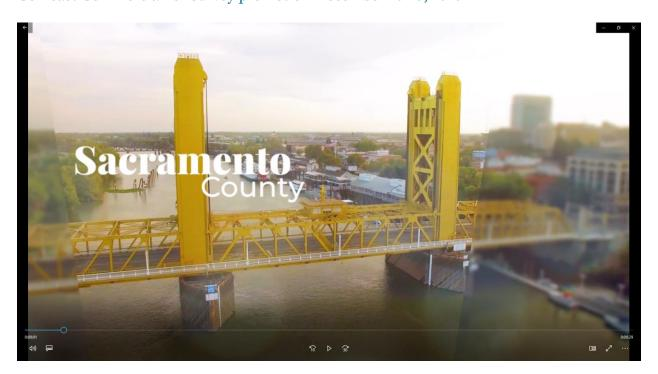


Have concerns about potential natural disasters in Sacramento County? Take the survey to help residents better prepare!





### Comcast Commercial for Survey promotion December 20-27, 2020





INVOICE DATE INVOICE NO. WC823273 12/27/2020 INVOICE DUE DATE BILL CYCLE 202012 1/31/2021

#### **AFFIDAVIT**

Market: Sacramnto-Stkton-Modesto Product: Comcast Order No: WC11555219

Estimate No: TIM Est No: 3182870 Contract Type: Single AE Name: Ray Tucker

Commercial Summary

Campaign No:

commercial summary						
Spot ID	Title	Zone	Networks	Spots	Cost	
NE1992470	SacCounty_LHMP2021	Citrus Heights/6066, Downtown Sac Uverse/4218, Downtown Sacramento/6065, Elk Grove Uverse/4220, Folsom	LIF, TRU, CNBC, NBCS, CNN, GSN, BET, CMT, NSCA, HLN, FOOD, DISC, ENT, TVL, TRAV,	840	\$941.00	

## Public Outreach Flyer for the Final Public and HMPC meetings and how to submit comments on the Draft Plan - July 28, 2021



## Help Reduce Disaster Losses in Your Community by Participating in the Sacramento County Local Hazard Mitigation Plan Update

Sacramento County is developing a Local Hazard Mitigation Plan (LHMP) Update to their 2016 plan. The purpose of this LHMP Update is to assess risk to natural hazards, implement actions to reduce future losses, and maintain eligibility for federal mitigation funds in accordance with the Disaster Mitigation Act of 2000. Partners in this planning effort include the incorporated communities of the City of Sacramento, Citrus Heights, Elk Grove, Folsom, Galt, Isleton, and Rancho Cordova and many special districts throughout the County.

#### What is Hazard Mitigation?

Hazard mitigation means any action taken to reduce or eliminate the long-term risk to human life and property from natural hazards.

#### Why is Natural Hazard Mitigation Important?

Most people who live or work in Sacramento County have been affected by natural hazards in one way or another. Sacramento County and its residents are vulnerable to a variety of hazards including floods, levee failure, drought, wildfire, and other severe weather events.

The rising costs associated with disaster response and recovery have focused the attention of federal, state, and local governments on addressing natural hazards before they occur. Obviously, torrential rains and floods cannot always be prevented from occurring. Planning for natural hazards and implementing mitigation measures, however, can reduce the impact of such events when they do occur. Emergency response and recovery costs; property damage; personal injury and loss of life; and the overall economic and social impact on the community can all be reduced, and in some instances eliminated through natural hazard mitigation.

#### Hazard Mitigation Plan and Plan Update Process

After securing Federal Emergency Management Agency (FEMA) mitigation grant funding, Sacramento County is using the funds to support an update of the 2016 LHMP. This LHMP Update is being developed by a Hazard Mitigation Planning Committee (HMPC) comprised of representatives from various County and City departments; neighboring jurisdictions; key federal, state, and local agency stakeholders; and the public.

The plan addresses an updated list of hazards, assesses the likely impacts of these hazards to the people and assets of the Sacramento County planning area, and establishes updated goals and prioritizes projects to reduce the impacts of future disasters on people and property as well as to critical facilities and infrastructure.

Another benefit of mitigation planning is that it can also help lessen the cost of flood insurance to the residents of Sacramento County and the City of Sacramento through FEMA's National Flood Insurance Program's (NFIP) Community Rating System.

#### National Flood Insurance Program's Community Rating System

The National Flood Insurance Program's (NFIP) Community Rating System (CRS) is a voluntary incentive program that recognizes and encourages community floodplain management activities that exceed the minimum NFIP requirements. As a result, flood insurance premium rates are discounted to reflect the reduced flood risk resulting from the community actions in meeting the goals of the CRS Program. The reduction in flood insurance premium rates is provided according to a community's CRS classification. Sacramento County and the City of Sacramento are currently both a CRS Class 2, which provides up to a 40 percent discount on flood insurance premiums for those located within the special flood hazard area (SFHA). Participation by these communities in CRS results in over \$2.8 million in annual savings to area residents on the cost of their flood insurance premiums.

#### Opportunities for Input

Members of the community have a very important role in this process. A draft of the LHMP Update is available for review and comment by the public and all interested stakeholders on the County website at: <a href="https://waterresources.saccounty.net/stormready/Pages/Local-Hazard-Mitigation-Plan-2017-Update.aspx.">https://waterresources.saccounty.net/stormready/Pages/Local-Hazard-Mitigation-Plan-2017-Update.aspx.</a>
It is also available (in printed copy) at the following location:

Arcade Library

2443 Marconi Avenue, Sacramento CA 95821

Hours: Tues - Sat 10am to 6pm (closed Sun and Mon)

A public meeting on the Draft Plan is scheduled for Tuesday August 3, 2021 from 5:30 – 7:00 pm (via Zoom) and final planning committee meeting will be held Wednesday August 4, 2021 from 9:00 – 11:00 am (also via Zoom). All interested stakeholders and members of the public are welcome to attend either of these meetings.

#### **Online Survey**

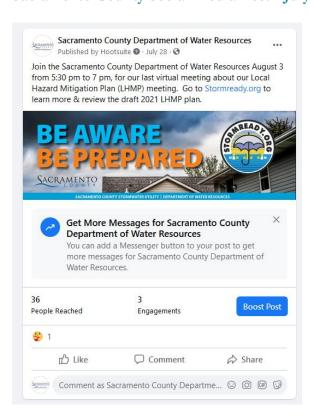
In addition, the public is invited to participate in an online survey on hazards and hazard mitigation in Sacramento County at StormReady.org and follow the link to Local Hazard Mitigation Plan, 2021.

For more information on this project and Zoom information for the upcoming meetings, go to the LHMP webpage at www.**StormReady.org** or click here:

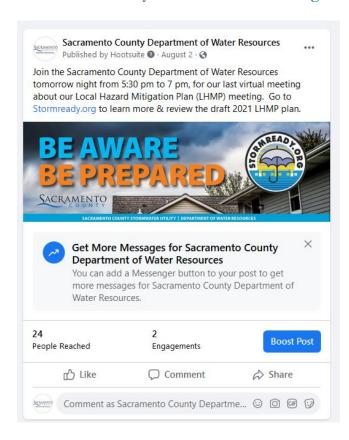
https://waterresources.saccounty.net/stormready/Pages/Local-Hazard-Mitigation-Plan-2017-Update.aspx. If you have questions or for additional information, please contact the following individuals:

George Booth	Jeanine Foster
Sacramento County Department of Water Resources	Foster Morrison Consulting Ltd.
Boothg@saccounty.net	jeanine.foster@fostermorrison.com

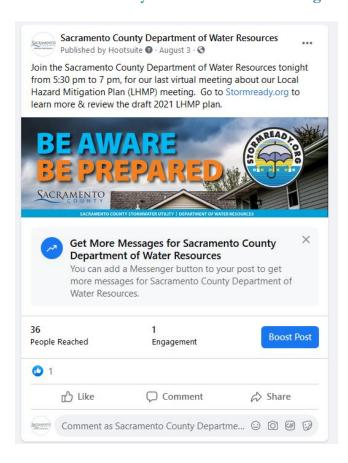
## Sacramento County Social Media Post - July 28, 2021



## Sacramento County Social Media Post - August 2, 2021




## Sacramento County Social Media Posts - August 3, 2021



Public Outreach at Sacramento County Public Library, Downtown (Arcade) Location





### **LHMP Survey**

An integral element in hazard mitigation planning is broad public participation. Information provided by residents fosters a better understanding of local hazard concerns and can spawn innovative ideas to reduce impacts of future hazard events. A public opinion survey was accomplished to gather information from Sacramento County Planning Area residents concerning local hazards. The survey was located on the County's LHMP website and survey participation was promoted through public meetings, program websites, press releases, social media, digital ads, and a Comcast commercial. as previously described. Following is a summary of survey results.

- ➤ 190 individuals took the survey.
- ➤ 51 out of the 190 people who responded were extremely concerned about the possibility of the community being affected by a disaster.
- Wildfire, drought, flood, and levee failure were hazards of greatest concern.
- > 52 out of 183 respondents noted that their house was in a floodplain, 50 out of 183 didn't know if their home was in a floodplain.
- > 85 out of 182 respondents noted that their house was protected by a levee, 31 out of 183 didn't know if their home was protected by a levee.
- > 87 out of 181 respondents had experienced a natural disaster.
- TV, email, direct mailings, and social media were the best choices to reach the public regarding disaster information and making homes more disaster resistant.

## Public Comments Received and How Addressed

Comment	Person	Metl	od Red	ceived	Comments	How addressed?		
Date	Commenting	Email	Phone	Written				
6/23/2021	Tom Monahan	X			Hi Jeanie, You may recall my concerns about Sacramento disaster planning for urban fires. Attached is a copy of a front page article in today's Sacramento Bee about how homeless camp fires could readily spread to neighborhoods. The paper also includes an opinion piece (not attached) called 'American River Parkway lost to indifference' by Marcos Breton. I fear that with the extensive drought, the indifference to potential fires goes way beyond just the Parkway. Thanks again for all of your efforts to try to plan for all the disasters we may face. Tom Monahan			

E /2E /2021	Ann Volal	v	Iganina	Hi Ann,
5/25/2021	Ann Kohl	X	Jeanine, This extensive and	Sorry for the delay in my response. I have had your
			impressive report	email up since last week. You are correct, this is a
			appears to be the draft	large report. A couple of items to note:
			for Mitigation Strategy	It is actually individual jurisdictions that are
			Development for the	participants to the LHMP based on FEMA
				requirements as to who is eligible. They must be an
				independent jurisdiction, with their own governing
			draft for the Arden	board. Thus the County, all the cities, and many
				special Districts are participants to this LHMP for a
				total of 32 participating jurisdictions. The list is
				provided at the end of this email. So, "areas" are not
			information, as well as	eligible to "participate" under this LHMP, but would
			any updates now	fall within the jurisdiction where they are located.
			available for Mitigation	That said, the flood issues within the Arden Creek
				and Carmichael areas are mostly captured within the
				unincorporated County. The Hazard Risk Assessment
			the Arden Arcade	for the County and the Sacramento County Planning
			Carmichael	Area are included in Chapter 4 of the Base Plan. With
				respect to information on your areas of interest, there
				is information on past occurrences/flood issues based
			would identify under	on input received. I would also suspect, that there are
			Subject, the specific communities involved,	other areas within the flood risk assessment of the LHMP that address the areas without naming them
			so we can easily	specifically, based on data received from different
			identify the	sources.
				For example, in Chapter 4, issues specific to Arden
			Questions:	Creek and Carmichael areas is mostly found in the
			Is there coordination	Past Occurrences sections of Chapter 4. I saw
			now with the County	reference to past issues on pages 4-92, 4-216, 4-77 and
			and cities on their	4-276. This LHMP is really a big picture document
			Climate Action Plans?	reflecting the totality of the hazards in each
			Unfortunately I have	participating jurisdiction; it should not be thought of
			lost track of where we	as a detailed study of any one area, which are generally
			are in the LHMP	done through other planning and design mechanisms.
			Update process. Is	The dropbox link to access all of these 2021
				documents is in the below email. There is not an
				active dropbox location for the 2016 LHMP, although
			be releasing drafts of	you can still access it on the County's Storm Ready
			specific Local Hazard	website:
			Mitigation Plans, and receive back	This project is currently in the internal Planning Committee Draft review stage, which is why you
				received this email. A public review draft will be going
				out in July; there will be a public and final planning
			draft for the overall	committee meeting in August and the 2021 LHMP
				Update is on schedule to go to Cal OES and FEMA
			available and open to	for review and approval in September.
			receive public	As far as you question on the Climate Action Plan
			comments? Is there an	Coordination between the County and cities, I am not
			revised estimate as to	in the loop on that. I do know that in February, the
			when the draft LHMP	County provided a draft of their updated Climate
			Update will go to the	Action Plan.
			BOS?	This LHMP project is done with the primary focus of
				providing FEMA eligibility for mitigation grant
			in the loop.	funding as well as developing information on the Risk
			Ann	and Vulnerability of the Sacramento County Planning
				Area and its participating jurisdictions to various
				natural hazards. Again, that said, it is intended to be a
				high level document to meeting FEMA requirements for an approved LHMP, and doesn't drill down to all
				the individual issues; although, possible mitigation
				measures can certainly focus on more detailed areas.
				Thanks for reaching out. Hope that helps.
				or reacting out. Trope time nerpo.

Comment			Comments	How addressed?		
Date	Commenting	Email	Phone	Written		
4/13/2021	Wendy Wilkinson	X			Hi Jeanine and George,	Hi Wendi,
	Wilkinson				Communities (flood	I will answer the second question. RD stands for Reclamation Districts – we have many RDs participating in this LHMP. As far as your first question, I will defer to George. I am not entirely sure where your house is and he is the one running the Delta Small Communities projects. In general, the Delta Small Communities project is being done for the five communities listed below. One of the goals is to identify various flood control options for the protection of those communities.  I hope that helps. Again thanks for being part of the LHMP process and let me know if you have additional questions.  Jeanine Foster

		1	<u> </u>		I
2/22/2021	Ann Kohl	X		Jeanine,	Pictures and documents were used to discuss that
					section of river, as well as past occurrences of
				back to me regarding	flooding.
				my question as to the	
				omission of the 1960	
				season flood records.	
				See attached pictures	
				from 1960's flood.	
				These attached pictures	
				were taken inside the	
				Roxburgh home (2719	
				Laurel Dr.) in 1960. Al	
				is standing in the water.	
				I remember vividly that	
				flood, since we had just	
				moved into our new	
				home along the Sierra	
				Branch of the Strong	
				Ranch Slough and were	
				the Roxburgh's	
				neighbors.	
				Al Roxburgh provided extensive historical	
				records of flooding	
				both before and after	
				Folsom Dam. His	
				family was one of the	
				original residents living	
				along the Sierra Branch	
				of the Strong Ranch	
				Slough, and Al wrote a	
				history of the	
				neighborhood. I have	
				his correspondence and	
				records.	
				Their home with its	
				extensive flood plain	
				and water retention	
				area has just sold.	
				The pictures were were	
				on display, along with	
				the attached County	
				Study Map of the Sierra	
				Branch, at the SOV	
				neighborhood's fall	
				annual meeting. They	
				should be in the	
				County DWR records.	
				There was severe	
				general flooding that	
				1960-1961 winter	
				season. Even with the	
				Folsom Dam I recall	
				that levees went down	
				in the Delta, the	
				agricultural open space	
				at H Street bridge was	
				flooded, our	
				neighborhood roads	
				flooded and we	
				couldn't get out. Fair	
				Oaks Blvd. at Monroe	
				wasn't passable, and	

the flood water over our yard was well over 2 feet, within 1 foot of our living room. The Sierra Branch was over its banks. Its flood plain and water retention areas were inadequate to handle the drainage or the severity of the storm and volume of rain water. Backflow came into the neighborhood as the American River was at capacity and the pumps at the levee were turned off. Also attached is the Roland Brady consultant's geology report, which discusses the Sierra Branch and has recommendations. There is also a lot of information on the concerns of individual residents with the impacts from new construction flooding lower neighbors. This is due to the increase in impervious surface area, builders scraping vegetation and grading lots prior to construction and elimination of water retention areas. This heightens FEMA risks for flooding. Is it possible for mitigation to require Title Companies, at point of sale, to reveal the risk of flooding for the parcel being sold, so new buyers know their specific hazard for future flooding. FEMA flood insurance might be required at point of sale and expand those with flood insurance, perhaps reducing the cost for all those carrying the insurance. Two requests: Please send the power point that you presented at the zoom meeting. The

Comment	Person		nod Re		Comments	How addressed?
Date	Commenting	Email	Phone	Written		
					information was impressive and I wanted to share it with park districts, the SOVNA Board members and others. Also can you provide a link to the grants by FEMA and others that you cited? Sending my best wishes and looking forward to receiving materials for the March meeting. Ann Kohl, Arden Arcade Sierra Branch Network	

2/19/2021	Tom	X	Thank you for	Hi Tom,
2/17/2021	Monahan	24	notifying me about	,
	1 vi O II ai I ai I			As I am working on sending a follow up to the
			LHMP Risk	Mitigation Strategy for the Sacramento County
			Assessment Update	LHMP. I wanted to thank you for your input. I
			(Zoom) Meeting,	believe most of your items were addressed either in
			which I found to be	the wildfire risk assessment that you will see included
			informative about the	in the updated LHMP as well as in the proposed
			status of current	mitigation action items.
			Sacramento County	
			writing as a member of	Specifically, based on your annotated input, the following is addressed:
			the general public,	
			residing in the City of	WF-1 - Map and Assess Vulnerability to Wildfire:
			Sacramento, in	Wildfire hazard areas are identified in the updated
			response to your plea in that meeting for	Chapter 4 Risk Assessment for the entire Sacramento County Planning Area and specific to each
			comment on the	participating jurisdiction. While it is not a scenario
			planning to date.	based assessment, potential loss estimates, key impacts
			My main disaster	and vulnerabilities are included in the wildfire risk
			planning concern is in	assessment.
			regard to the prospect	WF-2 – Incorporate Wildfire Mitigation Into the
			as have occurred in	Comprehensive Plan: Key wildfire risk assessment data, policies, and recommendations for addressing
			recent times in	wildfire risk are integrated into the County and City
			Northern California.	General Plans and to some extent in the County and
			More specifically, I am	City Emergency Operation Plans. Cal Fire requires
				incorporation into the General Plan for any
			climate driven increases	community that has areas located within the Very
			in the number and	High Fire Hazard Severity Zone.
			•	WF-6 – Structure and Infrastructure Projects: You are
			could lead to more	correct that retrofitting at-risk structures with ignition
			devastating wildfires in the canopy of trees	resistant materials is generally cost prohibitive in an urban area. There is a proposed action to consider
			common in many	this approach for critical facilities and other at-risk
				structures, but it likely will be difficult to implement
			– such as the City of	on a larger scale
			Sacramento, which is	WF-7 – Create Defensible Space around Structures
			known as the 'City of	and Infrastructures: This is also an important strategy.
			Trees.'	The County and Cities all have some type of
			In the material	vegetation management and defensible space
			presented in your Risk	ordinance that is intended to address these issues.
			Assessment meeting, I	Enforcement of these requirements have always been
			briefly noted the wildfire map for the	the issue. This will continue as a mitigation strategy in this LHMP.
			county, which	WF-8 – Conduct Maintenance to Reduce Risk. Your
				idea of: Routinely inspect and repress the use of open
			the perceived risk (in	fires among homeless encampments – particularly
			yellow) to be in the	during periods of high winds during dry seasons. This
			more non-urban	is a great idea, and one that is implemented on a more
				informal basis. It is recognized that homeless camps
			county – with, if I saw	contribute to ignitions.
			correctly, a tiny sliver of yellow along the	WF-9 – Implement a Fuels Management Program: Yes, this is being implemented by fire districts
				throughout Sacramento County at an urban scale. It is
			did not appear to be	also part of the mitigation strategy for this LHMP.
				WF-10 – Education and Awareness
			any of the cities in the	Programs/FireWise Communities: This mitigation
			county. That could be a	strategy is most often found in areas with a significant
			significant oversight.	Wildland Urban Interface (WUI) areas. The concept
				of forming neighborhood groups to conduct
			and fires of last August	education and mitigation in specific neighborhoods is
			through October, I	a good one, but not likely to gain much traction in

recall several or more days of winds in Sacramento gusting to 40mph, or more, through treetops and across leaf piles, dry grass and other potentially combustible materials. At times, it appeared to me that even an ill-timed spark from a BBQ, an electrical wire or any other source could potentially spread and grow rapidly – possibly reaching the tree canopy above, and intensifying. In that same time period, I have also bicycled along the American River pathway. The area is populated with numerous homeless camps scattered among the trees and dry brush. The number of people and the large and continual food preparation that takes place in those areas would appear to be a significant potential wildfire threat. I have seen open fires throughout that area and, in a strong wind, a wildfire could seemingly easily spread to the canopy of trees and even cross the river. When these concerns first came to my attention, I attempted to contact the City of Sacramento through its 311 service system (inquiry #200910-208660) – from which I was subsequently referred to the City Urban Forestry Department, and later to the Fire Department. In neither case was I able to find anyone who could speak knowledgeably to me about planning or preparations to contend with urban

Sacramento County, unless there is an area or two where neighborhood groups are willing to take on the effort. I don't see this being viable in Sacramento County.

WF-11 & WF-12– Increase Wildfire Risk Awareness/Educate Property Owners: This is always an effective approach to wildfire mitigation in all areas. It will be part of the Public Outreach efforts countywide and for all jurisdictions.

Again, thank you for taking the time to provide input. I do believe that given the regional wildfires in California over the last several years, the urban wildfire issue is becoming a greater concern and will be reflected as such in the updated LHMP. Jeanine Foster

Comment	Person	Method Re	eceived	Comments	How addressed?
Date	Commenting	T 11 D1	<b>XX</b> // •		
	Ö	Email Phone	e Written		
				wildfires. It was not	
				until I contacted my	
				City Counsilman, Jay	
				Schenirer's office	
				directly, that I was	
				referred to your	
				disaster planning	
				process. From your Risk	
				Assessment meeting, I	
				understand that the	
				City of Sacramento, as	
				with all jurisdictions,	
				would need to have	
				mitigation action plans	
				in order to be included	
				in the planning process,	
				and to be recognized	
				by FEMA. I also	
1				understood that the	
				responsibility for the	
				creation of such plans	
				is local responsibility	
				which, I presume, means at the discretion	
				of each individual	
				jurisdiction. Yet,	
				having already made	
				several calls and other	
				contacts in regard to	
				potential urban wildfire	
				planning, my	
				comments here	
				represent my latest and	
				best effort to direct	
				attention to the need	
				for planning in that	
				regard. My hope is that, by	
				offering these	
				comments about your	
				risk planning efforts,	
				more thorough	
				attention will be	
				directed to risks and	
				potential mitigations	
				for urban wildfires in	
				the County, the City of	
				Sacramento (and its	
				other urban	
				jurisdictions) – thereby	
				helping to prevent	
				some future urban	
				wildfire(s.) Again, thank you for the	
				opportunity to present	
				these concerns.	
	1	1 1	1	The controlling.	

- / /			A 11	hr : 111 C1 ::
2/17/2021	Ann Kohl,	X	All,	Meeting was attended by some of these residents.
	Chris Tooker,		Jeanine is the	
	Steve		consultant on the	
	Fishbein,		County's (FEMA	
	Anne Del		required) Update of its	
	Core		Risk Assessment Plan.	
	Corc		The third meeting is	
			today at 1 PM. See	
			below for the	
			notification and invite	
			to attend today's	
			meeting and submit	
			your comments.	
			The Arden Arcade	
			Sierra Branch	
			Committee submitted a	
			safety request at the	
			second meeting as we	
			are alarmed that the	
			Sierra Branch of the	
			Strong Ranch Slough is	
			not now included in	
			the County's ALERT	
			system for flooding.	
			Therefore residents	
			living along the two	
			tributaries of the Sierra	
			Branch do not receive	
			advance warning of	
			flash floods.	
			We have requested that	
			the Sierra Branch be	
			monitored and	
			included in the ALERT	
			system. Also we have	
			requested a civil	
			defense plan be	
			developed to notify	
			residents with lots,	
			streets, streams and	
			creeks subject to	
			flooding where to go	
			when we need to move	
			to higher ground.	
			Roads (Morse, Fulton	
			at Monroe, Joseph,	
			Jonas, Northrop, Sierra	
			Blvd., Laurel Dr.,	
			Crocker, Adams, etc.)	
			historically have not	
			been passable when we	
			have had	
			approximately 2" of	
			rain in 12 hours and	
			with general flooding.	
			Climate Change	
			projections are that the	
			Sacramento area will	
			have more years of	
			drought and then short	
			periods of intense rain	
			storms. The American	
			and Sacramento Rivers	

Comment Person	Meth	od Red	ceived	Comments	How addressed?
Date Commenting	Email 1	Phone	Written		
				may in the future be at capacity and local drainage pumps turned off causing back flow into our neighborhoods. SOV resident experienced significant flooding in 1960, 1986, 1997 and 2017 and many of us who were here then carry FEMA flood insurance. (Title insurance doesn't doesn't seem to provide this historical flooding information to new buyers.) Three neighbors reported that they received notification from FEMA that their flood insurance was available to help them finance raising their homes. Hope that some SOV residents can attend today's meeting.	

10/27/2020 Supervisor In the update presently Their comment was acknowledged and was circulated Χ underway we are to the County. With respect to the permit process, it Susan Peters; seeking assurance that was confirmed that there is a permit process with Chris Tooker; the County Alert specific requirements to address stormwater issues that Mary Swisher; system for flooding will must be followed in any development project. Jenny Smith; monitor and include Beth the Sierra Branch of McClure; the Strong Ranch Barbara Slough. Presently it Gardner and does not. See the DWR County study Dohald map of the Sierra Thornberry; Branch's two tributaries Lois Kerr; for recent history of Mike Grace flooding. Sara Hunt; I received the DWR Sara Lu and "Be Storm Ready!" Zane Vorhes; mailer. It does include Karen and a lot of very valuable Dennis information. Please email me a copy and I Loheit; Anne will send it again to all Bowlus; my neighbors on the Norm and Sierra Branch Sue Poppon; Committee. Will Our neighborhoods are Roxburgh; presently seeing Kitty Sorrells; significant changes in Henry and drainage with all the Darleen new construction and renovations, with the Saunders; decrease in impervious Kenneth surface area and Noack; Rob diminished floodplains Burness; and water retention Roland Brady; areas. We need for Gregg there to be information Fishman; included from the Terri County DWR that all Townsend; owner's are required to get permits for any new Ted and Lauri construction and Defazio renovations. Impervious surface area must be limited and not be increased. Those of us lower in the watershed's natural drainage system, or even next door, are now being flooded from storm water runoff with new construction and renovation projects. We need for the County DWR to monitor permits pulled by owners for their projects, so that their stormwater runoff will be retained on site.

# A.3 Sacramento County Step 3: Coordinate (with other Agencies)

This planning step credits coordinating with other agencies and key stakeholders and incorporating other plans and other agencies' efforts into the floodplain management plan or LHMP. Other agencies and organizations were contacted to determine if they have studies, plans and information pertinent to the floodplain management plan, to determine if their programs or initiatives may affect the community's program, inviting them to participate in the planning process, and otherwise asking them to support the community's efforts in this LHMP Update. Coordination efforts with these other agencies are documented in Table A-3 below and as detailed throughout the LHMP Update, specifically in Chapters 3 and 4, as well as in Appendix B, references.

Table A-3 List of Agencies and Key Stakeholders Coordinated with Through the 2021 LHMP Update Process

Agency Name/ Contact	Date	Mechanism	Contacted via Mail/email	Contacted via Phone	Contacted Face-to Face/Virtual Meeting	Topics Discussed
CA DWR/ Michael Gill	10/28/2020		X			Obtained NFIP Community Information System Data to support the LHMP Update process
CA DWR/ Sami Nall	11/10/2020		X			Obtained input on DSOD dam data to support the LHMP process and inviting input to the process
California Dept of Conservation	11/6/2020	Website request	X	X		Williamson Act data
California Dept of Conservation	11/13/2020		X	X		Williamson Act data and other important famland
National Weather Service/ Michelle Mead	12/7/2020		X			Checked in with NWS to determine any new data sources for weather to support the LHMP update

Agency Name/ Contact	Date	Mechanism	Contacted via Mail/email	Contacted via Phone	Contacted Face-to Face/Virtual Meeting	Topics Discussed
City of Citrus Heights/Jason Baldwin, Police Lieutenant	7/28/2021	Sacramental Operational Area Council Outreach email via County OES	X			Solicited input on the Sacramento County LHMP Update Public Review Draft
City of Citrus Heights/Kris Frey, Police Lieutenant	7/28/2021	Sacramental Operational Area Council Outreach email via County OES	X			Solicited input on the Sacramento County LHMP Update Public Review Draft
City of Elk Grove/Jamie Hudson, Real-Time Info Supervisor	7/28/2021	Sacramental Operational Area Council Outreach email via County OES	X			Solicited input on the Sacramento County LHMP Update Public Review Draft
City of Folsom/Rick Hillman, Police Chief	7/28/2021	Sacramental Operational Area Council Outreach email via County OES	X			Solicited input on the Sacramento County LHMP Update Public Review Draft
City of Galt/ Brian Kalinowski, Div. Commander Galt PD	7/28/2021	Sacramental Operational Area Council Outreach email via County OES	X			Solicited input on the Sacramento County LHMP Update Public Review Draft
City of Rancho Cordova/ Todd Humphrey, Facilities Manager	7/28/2021	Sacramental Operational Area Council Outreach email via County OES	X			Solicited input on the Sacramento County LHMP Update Public Review Draft
City of Rancho Cordova/ Tim Watson, Facilities Manager staff	7/28/2021	Sacramental Operational Area Council Outreach email via County OES	X			Solicited input on the Sacramento County LHMP Update Public Review Draft
Law Agencies/Mark Cherry, Sergeant Sac Sheriff	7/28/2021	Sacramental Operational Area Council Outreach email via County OES	X	_		Solicited input on the Sacramento County LHMP Update Public Review Draft

Agency Name/ Contact	Date	Mechanism	Contacted via Mail/email	Contacted via Phone	Contacted Face-to Face/Virtual Meeting	Topics Discussed
Fire Districts/Charles Jenkins, Assistant Chief, SMFD	7/28/2021	Sacramental Operational Area Council Outreach email via County OES	X			Solicited input on the Sacramento County LHMP Update Public Review Draft
Fire Districts/Tyler Wagaman, Assistant Chief, SMFD	7/28/2021	Sacramental Operational Area Council Outreach email via County OES	X			Solicited input on the Sacramento County LHMP Update Public Review Draft
Flood Control and Reclamation District/Lennard Bravo, Associate Civil Engineer	7/28/2021	Sacramental Operational Area Council Outreach email via County OES	X			Solicited input on the Sacramento County LHMP Update Public Review Draft
Flood Control and Reclamation District/Rodney Goss, Senior Civil Engineer	7/28/2021	Sacramental Operational Area Council Outreach email via County OES	X			Solicited input on the Sacramento County LHMP Update Public Review Draft
Water Districts/ Steve Pimentel, DWR Sr. Civil Engineer	7/28/2021	Sacramental Operational Area Council Outreach email via County OES	X			Solicited input on the Sacramento County LHMP Update Public Review Draft
Utility Districts/ Kyle Broyhill, Emergency Preparedness Specialist II SMUD, Vice Chairperson	7/28/2021	Sacramental Operational Area Council Outreach email via County OES	X			Solicited input on the Sacramento County LHMP Update Public Review Draft
Utility Districts/ Antoinette Benson, SMUD Project Manager II	7/28/2021	Sacramental Operational Area Council Outreach email via County OES	X			Solicited input on the Sacramento County LHMP Update Public Review Draft
Public Health/ Olivia Kasirye, DHHS Public Health Officer	7/28/2021	Sacramental Operational Area Council Outreach email via County OES	X			Solicited input on the Sacramento County LHMP Update Public Review Draft

Agency Name/ Contact	Date	Mechanism	Contacted via Mail/email	Contacted via Phone	Contacted Face-to Face/Virtual Meeting	Topics Discussed
Public Health/ Brian Aiello, DHHS Sr. Health Program Coordinator	7/28/2021	Sacramental Operational Area Council Outreach email via County OES	X			Solicited input on the Sacramento County LHMP Update Public Review Draft
Non-governmental organizations/ Holly Brown, Program Manager Hands on Sacramento	7/28/2021	Sacramental Operational Area Council Outreach email via County OES	X			Solicited input on the Sacramento County LHMP Update Public Review Draft
Non-governmental organizations/ Lynn Pesely, MRC	7/28/2021	Sacramental Operational Area Council Outreach email via County OES	X			Solicited input on the Sacramento County LHMP Update Public Review Draft
Sacramento County Coroner/ Kimberly Gin, Sac County Coroner	7/28/2021	Sacramental Operational Area Council Outreach email via County OES	X			Solicited input on the Sacramento County LHMP Update Public Review Draft
Sacramento Metro Fire/ Robert Bruce	1/28/2020 & 7/29/2021	Public Health Emergency Preparedness (PHEP) Partnership Meeting (1/28/20) and PHEP Outreach email (7/29/21)	X		X	In 2020, informed the group that the LHMP Update was soon to be initiated/Solicited input on the Sacramento County LHMP Update Public Review Draft
Sacramento Metro Fire/ Randall Hein	1/28/2020 & 7/29/2021	Public Health Emergency Preparedness (PHEP) Partnership Meeting (1/28/20) and PHEP Outreach email (7/29/21)	X		X	In 2020, informed the group that the LHMP Update was soon to be initiated/Solicited input on the Sacramento County LHMP Update Public Review Draft

Agency Name/ Contact	Date	Mechanism	Contacted via Mail/email	Contacted via Phone	Contacted Face-to Face/Virtual Meeting	Topics Discussed
Sacramento Metro Fire/ Maurice Johnson	1/28/2020 & 7/29/2021	Public Health Emergency Preparedness (PHEP) Partnership Meeting (1/28/20) and PHEP Outreach email (7/29/21)	X		X	In 2020, informed the group that the LHMP Update was soon to be initiated/Solicited input on the Sacramento County LHMP Update Public Review Draft
Child Action Inc./ Carmela Garcia	1/28/2020 & 7/29/2021	Public Health Emergency Preparedness (PHEP) Partnership Meeting (1/28/20) and PHEP Outreach email (7/29/21)	X		X	In 2020, informed the group that the LHMP Update was soon to be initiated/Solicited input on the Sacramento County LHMP Update Public Review Draft
Child Action Inc./ Jennine Greenwell	1/28/2020 & 7/29/2021	Public Health Emergency Preparedness (PHEP) Partnership Meeting (1/28/20) and PHEP Outreach email (7/29/21)	X		X	In 2020, informed the group that the LHMP Update was soon to be initiated/Solicited input on the Sacramento County LHMP Update Public Review Draft
211 Sacramento/ Laurie Simon	1/28/2020 & 7/29/2021	Public Health Emergency Preparedness (PHEP) Partnership Meeting (1/28/20) and PHEP Outreach email (7/29/21)	X		X	In 2020, informed the group that the LHMP Update was soon to be initiated/Solicited input on the Sacramento County LHMP Update Public Review Draft

Agency Name/ Contact	Date	Mechanism	Contacted via Mail/email	Contacted via Phone	Contacted Face-to Face/Virtual Meeting	Topics Discussed
Cal OES/Lindsey Stanley	1/28/2020 & 7/29/2021	Public Health Emergency Preparedness (PHEP) Partnership Meeting (1/28/20) and PHEP Outreach email (7/29/21)	X		X	In 2020, informed the group that the LHMP Update was soon to be initiated/Solicited input on the Sacramento County LHMP Update Public Review Draft
California Department of Development Services/ Tamara Rodriquez	1/28/2020 & 7/29/2021	Public Health Emergency Preparedness (PHEP) Partnership Meeting (1/28/20) and PHEP Outreach email (7/29/21)	X		X	In 2020, informed the group that the LHMP Update was soon to be initiated/Solicited input on the Sacramento County LHMP Update Public Review Draft
California Highway Patrol/ Robin Johnson	1/28/2020 & 7/29/2021	Public Health Emergency Preparedness (PHEP) Partnership Meeting (1/28/20) and PHEP Outreach email (7/29/21)	X		X	In 2020, informed the group that the LHMP Update was soon to be initiated/Solicited input on the Sacramento County LHMP Update Public Review Draft
Sacramento City Unified School District/ Miamah Reed	1/28/2020 & 7/29/2021	Public Health Emergency Preparedness (PHEP) Partnership Meeting (1/28/20) and PHEP Outreach email (7/29/21)	X		X	In 2020, informed the group that the LHMP Update was soon to be initiated/Solicited input on the Sacramento County LHMP Update Public Review Draft

Agency Name/ Contact	Date	Mechanism	Contacted via Mail/email	Contacted via Phone	Contacted Face-to Face/Virtual Meeting	Topics Discussed
Sacramento City Unified School District/ Victoria Flores	1/28/2020 & 7/29/2021	Public Health Emergency Preparedness (PHEP) Partnership Meeting (1/28/20) and PHEP Outreach email (7/29/21)	X		X	In 2020, informed the group that the LHMP Update was soon to be initiated/Solicited input on the Sacramento County LHMP Update Public Review Draft
Sacramento County Office of Education/ Joelle Orrock	1/28/2020 & 7/29/2021	Public Health Emergency Preparedness (PHEP) Partnership Meeting (1/28/20) and PHEP Outreach email (7/29/21)	X		X	In 2020, informed the group that the LHMP Update was soon to be initiated/Solicited input on the Sacramento County LHMP Update Public Review Draft
Yolo County/ Douglas Brim, EMS Coordinator	1/28/2020 & 7/29/2021	Public Health Emergency Preparedness (PHEP) Partnership Meeting (1/28/20) and PHEP Outreach email (7/29/21)	X		X	In 2020, informed the group that the LHMP Update was soon to be initiated/Solicited input on the Sacramento County LHMP Update Public Review Draft
SMUD/ Patrick Durham	1/28/2020 & 7/29/2021	Public Health Emergency Preparedness (PHEP) Partnership Meeting (1/28/20) and PHEP Outreach email (7/29/21)	X		X	In 2020, informed the group that the LHMP Update was soon to be initiated/Solicited input on the Sacramento County LHMP Update Public Review Draft

Agency Name/ Contact	Date	Mechanism	Contacted via Mail/email	Contacted via Phone	Contacted Face-to Face/Virtual Meeting	Topics Discussed
The Regional Center for Volunteerism- Hands On Sacramento and the Sacramento region Emergency Food & Shelter Program/Community Link Capital Region/ Valeri Mihanovich	1/28/2020 & 7/29/2021	Public Health Emergency Preparedness (PHEP) Partnership Meeting (1/28/20) and PHEP Outreach email (7/29/21)	X		X	In 2020, informed the group that the LHMP Update was soon to be initiated/Solicited input on the Sacramento County LHMP Update Public Review Draft
Sacramento-Yolo Mosquito and Vector Control District/ Gary W Goodman, Manager	1/28/2020 & 7/29/2021	Public Health Emergency Preparedness (PHEP) Partnership Meeting (1/28/20) and PHEP Outreach email (7/29/21)	X		X	In 2020, informed the group that the LHMP Update was soon to be initiated/Solicited input on the Sacramento County LHMP Update Public Review Draft
Sacramento Native American Health Center, Sacramento/ Britta Guerrero, CEO	1/28/2020 & 7/29/2021	Public Health Emergency Preparedness (PHEP) Partnership Meeting (1/28/20) and PHEP Outreach email (7/29/21)	X		X	In 2020, informed the group that the LHMP Update was soon to be initiated/Solicited input on the Sacramento County LHMP Update Public Review Draft
Sacramento Food Bank/JR Hine	1/28/2020 & 7/29/2021	Public Health Emergency Preparedness (PHEP) Partnership Meeting (1/28/20) and PHEP Outreach email (7/29/21)	X		X	In 2020, informed the group that the LHMP Update was soon to be initiated/Solicited input on the Sacramento County LHMP Update Public Review Draft

Agency Name/ Contact	Date	Mechanism	Contacted via Mail/email	Contacted via Phone	Contacted Face-to Face/Virtual Meeting	Topics Discussed
FBI/DF Dewall	1/28/2020 & 7/29/2021	Public Health Emergency Preparedness (PHEP) Partnership Meeting (1/28/20) and PHEP Outreach email (7/29/21)	X		X	In 2020, informed the group that the LHMP Update was soon to be initiated/Solicited input on the Sacramento County LHMP Update Public Review Draft
Sacramento Air Quality Management District/ J Arno	1/28/2020 & 7/29/2021	Public Health Emergency Preparedness (PHEP) Partnership Meeting (1/28/20) and PHEP Outreach email (7/29/21)	X		X	In 2020, informed the group that the LHMP Update was soon to be initiated/Solicited input on the Sacramento County LHMP Update Public Review Draft
Sacramento Air Quality Management District/ M Loutzenhiser	1/28/2020 & 7/29/2021	Public Health Emergency Preparedness (PHEP) Partnership Meeting (1/28/20) and PHEP Outreach email (7/29/21)	X		X	In 2020, informed the group that the LHMP Update was soon to be initiated/Solicited input on the Sacramento County LHMP Update Public Review Draft
Sacramento Air Quality Management District/ J Chan	1/28/2020 & 7/29/2021	Public Health Emergency Preparedness (PHEP) Partnership Meeting (1/28/20) and PHEP Outreach email (7/29/21)	X		X	In 2020, informed the group that the LHMP Update was soon to be initiated/Solicited input on the Sacramento County LHMP Update Public Review Draft

Agency Name/ Contact	Date	Mechanism	Contacted via Mail/email	Contacted via Phone	Contacted Face-to Face/Virtual Meeting	Topics Discussed
Sacramento Air Quality Management District/ J Arno	1/28/2020 & 7/29/2021	Public Health Emergency Preparedness (PHEP) Partnership Meeting (1/28/20) and PHEP Outreach email (7/29/21)	X		X	In 2020, informed the group that the LHMP Update was soon to be initiated/Solicited input on the Sacramento County LHMP Update Public Review Draft
City of Sacramento Fire Department/R Potter	1/28/2020 & 7/29/2021	Public Health Emergency Preparedness (PHEP) Partnership Meeting (1/28/20) and PHEP Outreach email (7/29/21)	X		X	In 2020, informed the group that the LHMP Update was soon to be initiated/Solicited input on the Sacramento County LHMP Update Public Review Draft
City of Sacramento Fire Department/JM Sirney	1/28/2020 & 7/29/2021	Public Health Emergency Preparedness (PHEP) Partnership Meeting (1/28/20) and PHEP Outreach email (7/29/21)	X		X	In 2020, informed the group that the LHMP Update was soon to be initiated/Solicited input on the Sacramento County LHMP Update Public Review Draft
California Highway Patrol/VT Goonis	1/28/2020 & 7/29/2021	Public Health Emergency Preparedness (PHEP) Partnership Meeting (1/28/20) and PHEP Outreach email (7/29/21)	X		X	In 2020, informed the group that the LHMP Update was soon to be initiated/Solicited input on the Sacramento County LHMP Update Public Review Draft

### CA DWR/Michael Gill

From: Gill, Michael@DWR < Michael. Gill@water.ca.gov>

Sent: Wednesday, October 28, 2020 2:06 PM

To: Jeanine Foster < jeanine.foster@fostermorrison.com>

Subject: RE: NFIP community data request

Hi Jeanine,

I have attached the CIS information of the nine communities that were requested below. If you need anything else please let me know.

Thank You,

Michael Gill
Engineer, Water Resources
Community Assistance Section
Office of Floodplain Management
Division of Flood Management
CA Dept. of Water Resources

*Office: 916-574-1471 Mobile: 916-261-2582* 

#### California Dept of Conservation

### Good Morning,

Your request for Williamson Act data was forwarded to me.

Due to the lack of city and county reported enrollment data, the Department of Conservation does not host Williamson Act enrollment maps and/or data. For the most current and up to date information on the status of Williamson Act contracted parcels the Department suggests that interested parties contact the city or county in which the property resides. As you know the Williamson Act allows local landowners to enter into contracts with cities and/or counties, and as such, the participating city/county must retain a copy of each contract and therefore should have a record of each contracted parcel within its jurisdiction.

#### Sincerely,



### **Farl Grundy**

Associate Environmental Planner Division of Land Resource Protection Williamson Act / CEQA

**California Department of Conservation** 801 K Street, MS 14-15, Sacramento, CA 95814 T: (916) 324-7347 E: Farl.Grundy@conservation.ca.gov







#### California Dept of Conservation

From: Kisko, Kerri@DOC < Kerri.S. Kisko@conservation.ca.gov>

Sent: Friday, November 13, 2020 5:45 PM

To: Chris Morrison < chris.morrison@fostermorrison.com>

Subject: RE: Release of documents

Chris.

I have finished updating all the documents for Placer (2016), Sacramento (2018), Sutter (2018), and Yuba (2018). I have not had time to update the links on the website yet, but I didn't want you to have to wait until next week.

I have attached the documents that meet the Accessibility Standards for publishing. These include: Prime & Statewide Soils Lists (Sacramento\_gSSURGO.pdf, Sutter\_gSSURGO.pdf, and Yuba\_gSSURGO.pdf); Land Use Summary Tables (SAC\_1988\_2018.xlsx, SUT\_1988\_2018.xlsx, and YUB\_1988\_2018.xlsx); and Alternate Conversion Tables (Alternate\_Sacramento\_County\_2016-2018\_Land\_Use\_Conversion.pdf, Alternate\_Sutter\_County\_2016-2018\_Land\_Use\_Conversion.pdf, and Alternate\_Yuba\_County\_2016-2018\_land\_Use\_Conversion.pdf).

Several of our documents are not currently ADA compliant for the web due to time constraints and/or complexity. These documents are available through our File Request System. I have included the links to these documents below:

Placer County 2016:

(Placer 2014-2016 Conversion Table) placon16.xls:

https://filerequest.conservation.ca.gov/RequestFile/2817629

(Placer Prime & Statewide Soils List) Placer\_gSSURGO.pdf:

https://filerequest.conservation.ca.gov/RequestFile/2817748

(Placer Land Use Summary Table) PLA 1984 2016.xls:

https://filerequest.conservation.ca.gov/RequestFile/2817823

(Placer 2016 PDF Map) Pla16.pdf:

https://filerequest.conservation.ca.gov/RequestFile/2816267

Placer County Important Farmland Metadata.docx:

https://filerequest.conservation.ca.gov/RequestFile/2816268

Sacramento County 2018:

(Sacramento 2016-2018 Conversion Table) saccon18.xlsx:

https://filerequest.conservation.ca.gov/RequestFile/2817662

(Sacramento 2018 PDF Map) sac18.pdf:

https://filerequest.conservation.ca.gov/RequestFile/2816273

Sacramento County Important Farmland Metadata.docx:

https://filerequest.conservation.ca.gov/RequestFile/2816274

Sutter County 2018:

(Sutter 2016-2018 Conversion Table) sutcon18.xlsx:

https://filerequest.conservation.ca.gov/RequestFile/2817671

(Sutter 2018 PDF Map) sut18.pdf:

https://filerequest.conservation.ca.gov/RequestFile/2816308

Sutter County Important Farmland Metadata.docx:

https://filerequest.conservation.ca.gov/RequestFile/2816309

## CA DWR/Sami Nall

## **Email Log**

Project: Sacramento Cour	Date: 11/10/20			
Contact Name	Sami Nall, Sr. Engineer			
Contact Organization	CA DWR, Office of Floodplain Management			
Contact Email	Sami.Nall@water.ca.gov			
Subject	DSOD Dam Data: Hazard Classifications and Inundation Data			

Items Discussed
Reached out to Sami Nall at CA DWR to find out what source should be the most current for determining Hazard
Classifications and inundation data for dams, as different sources reported different data even within the CA DWR
DSOD. Sami indicated that both an annual document and the DSOD viewer should be current, but that the viewer
Should take precedent.

Follow	Follow-up					
Ву	Name:	Organization				
	Jeanine Foster	Foster Morrison				

From: Nall, Sami@DWR <Sami.Nall@water.ca.gov>

Sent: Tuesday, November 10, 2020 8:53 AM

To: Jeanine Foster < jeanine.foster@fostermorrison.com>

Subject: RE: California DWR, DSOD data

Hi Jeanine, Let me ask DSOD about this as I would think the viewer would be more current. However there is an updated document (dated 2019) at this link: https://water.ca.gov/-/media/DWR-Website/Web-Pages/Programs/All-Programs/Division-of-Safety-of-Dams/Files/Publications/2019-Dams-Within-Jurisdiction-of-the-State-of-California-Alphabetically-by-County a y20.pdf.

I believe DSOD publishes an updated list every year. However, it may be taking longer to publish it because of accessibility rules. I'll also check to see if an updated list will be published in 2020.

Thanks, Sami

# Sami Nall. P. E.

Senior Engineer, Office of Floodplain Management **Department of Water Resources** 3464 El Camino Avenue, Suite 200 Sacramento, CA 95821 Office: 916.574.1432

Email: Sami.Nall@water.ca.gov

## National Weather Service/ Michelle Mead

## **Email Log**

Project: Sacramento Cour	Date: 12/7/20			
Contact Name	Michelle Mead, Meteorologist in Charge			
Contact Organization	National Weather Service, WFO Sacramento			
Contact Email	michelle.mead@NOAA.gov			
Subject	Weather Data and Available Weather Stations			

Item	s Discussed	
Reach	hed out to Michelle to determine when	e to go for better/updated weather data as some of the weather stations
have	limited data and some have stopped k	reping data altogether. We try to find the stations that have the most data
for th	ne longest period of record (POR). M	chelle suggested looking at: XMACIS: <a href="https://xmacis.rcc-acis.org/">https://xmacis.rcc-acis.org/</a> - a site
that h	nas a lot of climate information.	
Follo	ow-up	
Ву	Name:	Organization
	Jeanine Foster	Foster Morrison

From: Michelle Mead - NOAA Federal < michelle.mead@noaa.gov>

Sent: Monday, December 7, 2020 11:39 AM

To: Jeanine Foster < jeanine.foster@fostermorrison.com>

Subject: Re: California Weather Data

Good morning Jeanine~

XMACIS: <a href="https://xmacis.rcc-acis.org/">https://xmacis.rcc-acis.org/</a> is a site that has alot of climate information you may also find useful. It's not the most user friendly, but does give you access to all historical climatological data. The Marysville AP data on this site is up to date. I added the max temps for Marysville over the past 20 years as an example.

I have been getting these hazard mitigation emails, but have not been able to attend.

Sincerely, Michelle







Michelle Mead Meteorologist in Charge (MIC) National Weather Service WFO Sacramento 3310 El Camino Ave. Suite 228 95821-6373

Office: (916) 979-3041 x222

Cell: (406) 370-8882

#### City of Citrus Heights/Jason Baldwin, Police Lieutenant

Subject: Comments Requested: Sac County 2021 LHMP Update

From: Gieselman. David < Gieselman D@SacOES.org>

Sent: Wednesday, July 28, 2021 12:25 PM

This message is sent to all Sacramento Operational Area (OA) Council representatives and alternate reps.

Please see the attached Press Release related to the LHMP Update, as well as the text and weblink below from Jeanine Foster at Foster Morrison Consulting. Contact information and comment instructions are provided in the attachment. Due date for comments is August 13, 2021.

Thank you,

David Gieselman, Senior Office Assistant, Sacramento County OES 3720 Dudley Bl. #122, McClellan, CA 95652 <u>gieselmand@sacoes.org</u> Desk (916) 874-4673, Mobile (916) 366-6119, Fax (916) 854-9565																					
***	***	***	*** ***	***									*** ***	 	 	 	 	 ***	***	***	***
٨١١																					

**WE WANT YOUR INPUT!** The Sacramento County 2021 Local Hazard Mitigation Plan (LHMP) Update - Public Review Draft is available for review and comment on the County StormReady.org website at: <a href="https://waterresources.saccounty.net/stormready/Pages/Local-Hazard-Mitigation-Plan-2017-Update.aspx">https://waterresources.saccounty.net/stormready/Pages/Local-Hazard-Mitigation-Plan-2017-Update.aspx</a>.

See attached Press Release for information on how to submit comments and information for attending the final Public and Planning Committee Meetings for this project.

This 2021 LHMP Update Project, kicked off in August 2020, resulted in an updated Countywide LHMP that will guide natural hazard mitigation in the County over the next five years. With 32 participating jurisdictions from the Sacramento County Planning Area and well over 225

mitigation actions and projects identified to date, a FEMA approved LHMP Update for Sacramento County will enable participating jurisdictions to be eligible for FEMA pre and post mitigation grant programs and also supports a reduction in flood insurance premiums to residents of Sacramento County and the City of Sacramento through their participation in the National Flood Insurance Program's (NFIP) Community Rating System (CRS).

If you have any questions, please contact Jeanine Foster at <u>Jeanine.foster@fostermorrison.com</u> or boothg@saccounty.net.

Thanks for your support on this important project!

Jeanine Foster
Foster Morrison Consulting
(303) 717-7171

City of Citrus Heights/Kris Frey, Police Lieutenant

See above image for City of Citrus Heights/Jason Baldwin.

City of Elk Grove/Jamie Hudson, Real-Time Info Supervisor

See above image for City of Citrus Heights/Jason Baldwin.

City of Folsom/Rick Hillman, Police Chief

See above image for City of Citrus Heights/Jason Baldwin.

City of Galt/ Brian Kalinowski, Div. Commander Galt PD

See above image for City of Citrus Heights/Jason Baldwin.

City of Rancho Cordova/ Todd Humphrey, Facilities Manager

See above image for City of Citrus Heights/Jason Baldwin.

City of Rancho Cordova/ Tim Watson, Facilities Manager staff

See above image for City of Citrus Heights/Jason Baldwin.

Law Agencies/Mark Cherry, Sergeant Sac Sheriff

See above image for City of Citrus Heights/Jason Baldwin.

Fire Districts/Charles Jenkins, Assistant Chief, SMFD

See above image for City of Citrus Heights/Jason Baldwin.

#### Fire Districts/Tyler Wagaman, Assistant Chief, SMFD

See above image for City of Citrus Heights/Jason Baldwin.

Flood Control and Reclamation District/Lennard Bravo, Associate Civil Engineer

See above image for City of Citrus Heights/Jason Baldwin.

Flood Control and Reclamation District/Rodney Goss, Senior Civil Engineer

See above image for City of Citrus Heights/Jason Baldwin.

Water Districts/ Steve Pimentel, DWR Sr. Civil Engineer

See above image for City of Citrus Heights/Jason Baldwin.

Utility Districts/ Kyle Broyhill, Emergency Preparedness Specialist II SMUD, Vice Chairperson

See above image for City of Citrus Heights/Jason Baldwin.

Utility Districts/ Antoinette Benson, SMUD Project Manager II

See above image for City of Citrus Heights/Jason Baldwin.

Public Health/Olivia Kasirye, DHHS Public Health Officer

See above image for City of Citrus Heights/Jason Baldwin.

Public Health/ Brian Aiello, DHHS Sr. Health Program Coordinator

See above image for City of Citrus Heights/Jason Baldwin.

Non-governmental organizations/ Holly Brown, Program Manager Hands on Sacramento

See above image for City of Citrus Heights/Jason Baldwin.

Non-governmental organizations/ Lynn Pesely, MRC

See above image for City of Citrus Heights/Jason Baldwin.

Sacramento County Coroner/ Kimberly Gin, Sac County Coroner

See above image for City of Citrus Heights/Jason Baldwin.

#### Sacramento Metro Fire/Robert Bruce

From: Jeanine Foster

**Sent:** Thursday, July 29, 2021 6:27 PM

To: jarno@airquality.org; Bruce.robert@metrofire.ca.gov; scajkowskij@scada.org; carmela.garcia@childaction.org; Jenninegreenwell@childaction.org; hein.randall@metrofire.ca.gov; Johnson.maurice@metrofire.ca.gov; jonesmj@sacsheriff.com; metzingerj@saccounty.net; vmihanovich@communitylinkcr.org; myerspaul@saccounty.net; rpotter@sfd.cityofsacramento.org; tamara.rodriguez@dds.ca.gov; laurie.simon@211sacramento.org; jmsirney@sfd.cityofsacramento.org; Lindsey.stanley@caloes.ca.gov; pkent@elkgrovepd.org; jkearsing@elkgrovepd.org; vtgoonis@chp.ca.gov; Johnson, Robin@CHP < RoJohnson@chp.ca.gov>; mloutzenhiser@airquality.org; DBowers@cityofsacramento.org; lgroves@cityofsacramento.org; dfdewall@fbi.gov; stephanie.carillo@phl.org; miamah-reed@scusd.edu; Victoria-flores@scusd.edu; jorrock@scoe.net; nwoodsandrews@scoe.net; jrhine@sacramentofoodbank.org; jchan@airquality.org; brittaag@snahc.org; gwgoodman@fightthebite.net; frodriguez@folsom.ca.us; douglas.brim@yolocounty.org; Patrick.Durham@smud.org; AalborgH@saccounty.net; barcellosm@saccounty.net; CossioC@saccounty.net
Cc: Booth. George < boothg@SacCounty.NET>; Chris Morrison < chris.morrison@fostermorrison.com> Subject: Sacramento County Local Hazard Mitigation Plan Update - Public Review Draft

All – this message is being sent to the PHEP Partnership Group.

**WE WANT YOUR INPUT!** The Sacramento County 2021 Local Hazard Mitigation Plan (LHMP) Update - Public Review Draft is available for review and comment on the County StormReady.org website at:

https://waterresources.saccounty.net/stormready/Pages/Local-Hazard-Mitigation-Plan-2017-Update.aspx.

See attached Press Release for information on how to submit comments and information for attending the final Public and Planning Committee Meetings for this project. Due Date for comments is August 13, 2021.

The 2021 LHMP Update Project, kicked off in August 2020, resulted in an updated Countywide LHMP that will guide natural hazard mitigation in the County over the next five years. With 32 participating jurisdictions from the Sacramento County Planning Area and well over 225 mitigation actions and projects identified to date, a FEMA approved LHMP Update for Sacramento County will enable participating jurisdictions to be eligible for FEMA pre and post mitigation grant programs and also supports a reduction in flood insurance premiums to residents of Sacramento County and the City of Sacramento through their participation in the National Flood Insurance Program's (NFIP) Community Rating System (CRS).

If you have any questions, please contact Jeanine Foster at Jeanine.foster@fostermorrison.com or boothg@saccounty.net.

Thanks for your support on this important project!

From: Booth. George on behalf of DEP-Johnson. Prabhjot

To: Pimentel. Dawn; Booth. George

Cc: Aalborg. Hannah; jarno@airquality.org; troybair@csdfire.com; Barcellos. Mark; Bruce.robert@metrofire.ca.gov;

Cantelme. Steve; czajkowskij@sacda.org; Cossio. Carlos; Flynn. MaryJo; carmela.Garcia@childaction.org; GardnerRa@saccounty.net; Gonzalez. Anthony; Jenninegreenwell@childaction.org; Harris. Pamela (DHS);

Hein.Randall@metrofire.ca.gov; incer@sacOES.org; Johnson.maurice@metrofire.ca.gov; Ssd-

jonesmj@sacsheriff.com; Kasirye. Olivia; Kunker. Shelly; Lewis. Chad (SacSheriff); Magnino. David; Merin. Benjamin; McCoy. Kelly; metzingerj@saccounty.net; vmihanovich@communitylinkcr.org; Moriki. Kelly; myerspaul@saccounty.net; Olson. Karen; Pena. Phyllis; Pesely. Lynn; rpotter@sfd.cityofsacramento.org; Tamara.Rodriguez@dds.ca.gov; Schaefers. James (SacSheriff); Laurie.simon@211sacramento.org;

jmsirney@sfd.cityofsacramento.org; Lindsey.stanley@caloes.ca.gov; Tam. Karman; Van Buren. James; Whaley.

Doug (DA); White. Jamie; pkent@elkgrovepd.org; jkearsing@elkgrovepd.org; Hawkins. Matthew; vtgonis@chp.ca.gov; rojohnson@chp.ca.gov; MLOUTZENHISER@airquality.org; Mori. Dominico (Nick); DBowers@cityofsacramento.org; lgroves@cityofsacramento.org; dfdewaal@fbi.gov; Gallelo. Julie; stephanie.carillo@phi.org; miamah-reed@scusd.edu; Victoria-Flores@scusd.edu; jorrock@scoe.net;

nwoodsandrews@scoe.net; jrhine@sacramentofoodbank.org; jchan@airquality.org; Saelee. Gen (SacSheriff); Cotten. Cody (SacSheriff); brittaag@snahc.org; gwgoodman@fightthebite.net; frodriguez@folsom.ca.us; Bongiorno. Brenda; Sandoval. Andrea; Abe. Elvira; Kelly.Soule@water.ca.gov; Floyd. Megan; Booth. Dana; Karidis. Dennis; Duncan. Robert; douglas.brim@yolocounty.org; Bridges. Clarice; Mohar. Craig (Sacramento PD);

Patrick.Durham@smud.org

Subject: FW: PHEP Partnership Meeting

Start: Tuesday, January 28, 2020 9:00:00 AM End: Tuesday, January 28, 2020 11:00:00 AM

Location: 7001A East Parkway, Sacramento, CA 95823 - Conference Room 1

Attachments: image002.jpg

PHEP Partnership Agenda January 2020.docx

I pitched LHMP at this meeting

Just FYI for CRS credits



## Meeting Record

Project: LHMP UPDA	Project: LHMP UPDATE -SAL COUNTY Date: 8/18/20						
Meeting Purpose: Public Health Emergency Reparedness Part. MTG							
(PHEP)							
Attendees See atta	ched SIGN-IN	landourside agencies notes	(below)				
Name	Title	Contact Phone					
		,					
*							
			]				
*			_				
Items Discussed							
George Booth	represented Cou	nty NW R in praviding	]				
presentation on	1	floodplains. As part of					
this presents	thon beough	intormed the group					
their the sa	cramento Cu	inta LHMP Update was					
schoduled to 1	e kicked of	t in late summer 2020					
He forther into	ormed the ar	MIA Part Ha Deald las	]				
involved in 4	the 2070 S	Sac County 1 HAIP U place					
Follow-up							
Consider induding PHEP aftendees on							
1 HMP DOTREACH LIST WYITIN DREW TO							
Ltry D 1) odate	Meenras +	Drouiding additional					
intor mention	on how th	es could be Nudwed IN-	the proces				
By Name		Organization					
Jeanine Fox	ter for	Orounding additional in- organization  Fost Mullison Sec County	OWR				
hoal	to broth		7				
gerr	ge booth						

#### Sacramento Metro Fire/Randall Hein

See above image for Sac Metro Fire/Robert Bruce.

#### Sacramento Metro Fire/ Maurice Johnson

See above image for Sac Metro Fire/Robert Bruce.

#### Child Action Inc./ Carmela Garcia

See above image for Sac Metro Fire/Robert Bruce.

#### Child Action Inc./ Jennine Greenwell

See above image for Sac Metro Fire/Robert Bruce.

#### 211 Sacramento/Laurie Simon

See above image for Sac Metro Fire/Robert Bruce.

#### Cal OES/Lindsey Stanley

See above image for Sac Metro Fire/Robert Bruce.

#### California Department of Development Services / Tamara Rodriquez

See above image for Sac Metro Fire/Robert Bruce.

#### California Highway Patrol/Robin Johnson

See above image for Sac Metro Fire/Robert Bruce.

#### Sacramento City Unified School District/ Miamah Reed

See above image for Sac Metro Fire/Robert Bruce.

#### Sacramento City Unified School District/ Victoria Flores

See above image for Sac Metro Fire/Robert Bruce.

#### Sacramento County Office of Education/ Joelle Orrock

See above image for Sac Metro Fire/Robert Bruce.

#### Yolo County/ Douglas Brim, EMS Coordinator

See above image for Sac Metro Fire/Robert Bruce.

#### SMUD/ Patrick Durham

See above image for Sac Metro Fire/Robert Bruce.

The Regional Center for Volunteerism-Hands On Sacramento and the Sacramento region Emergency Food & Shelter Program/Community Link Capital Region/ Valeri Mihanovich

See above image for Sac Metro Fire/Robert Bruce.

Sacramento-Yolo Mosquito and Vector Control District/ Gary W Goodman, Manager

See above image for Sac Metro Fire/Robert Bruce.

Sacramento Native American Health Center, Sacramento/Britta Guerrero, CEO

See above image for Sac Metro Fire/Robert Bruce.

Sacramento Food Bank/JR Hine

See above image for Sac Metro Fire/Robert Bruce.

FBI/DF Dewall

See above image for Sac Metro Fire/Robert Bruce.

Sacramento Air Quality Management District/ J Arno

See above image for Sac Metro Fire/Robert Bruce.

Sacramento Air Quality Management District/ M Loutzenhiser

See above image for Sac Metro Fire/Robert Bruce.

Sacramento Air Quality Management District/ J Chan

See above image for Sac Metro Fire/Robert Bruce.

Sacramento Air Quality Management District/ J Arno

See above image for Sac Metro Fire/Robert Bruce.

City of Sacramento Fire Department/R Potter

See above image for Sac Metro Fire/Robert Bruce.

### City of Sacramento Fire Department/JM Sirney

See above image for Sac Metro Fire/Robert Bruce.

### California Highway Patrol/VT Goonis

See above image for Sac Metro Fire/Robert Bruce.

# A.4 Meeting Handouts

Below are the handouts for each meeting held during the planning process for this Plan Update.

## A.4.1. Kickoff Meeting Handouts

Sacramento County Hazard Identification and Profiles –2021

Disaster Declarations and National Weather Service Research

Sacramento County – Disaster Declarations 1950-2020

Year	Disaster Name	Disaster Type	Disaster Cause	Disaster #	State Declaration #	Federal Declaration #
2020	Covid-19	Pandemic	Pandemic	DR-4482	3/4/2020	1/20/2020
2017	California Severe Winter Storms, Flooding, Mudslides	Flood	Storms	DR-4308	3/7/2017	4/1/2017
2017	California Severe Winter Storms, Flooding, And Mudslides	Flood	Storms	DR-4305	2/10/2017	3/16/2017
2017	California Severe Winter Storms, Flooding, Mudslides	Flood	Storms	DR-4301	_	2/14/2017
2014	Napa Earthquake	Natural	Earthquake	EM-4193	_	9/17/2014
2014	California Drought	Drought	Drought	GP 2014-13	1/17/2014	_
2008	Central Valley Drought	Drought	Drought	GP 2008-03	6/12/2008	_
2008	2008 January Storms	Flood	Storms	GP 2008-01	1/5/2008	_
2005/2006	2005/06 Winter Storms	Flood	Storms	DR-1628	_	2/3/2006
2005	Hurricane Katrina Evacuations	Economic	Hurricane	EM-3248 2005	-	9/13/2005
2001	Energy Emergency	Economic	Greed	GP 2001	1/1/2001	_
1998	1998 El Nino Floods	Flood	Storms	DR-1203	Proclaimed	2/19/1998

Year	Disaster Name	Disaster Type	Disaster Cause	Disaster #	State Declaration #	Federal Declaration #
1997	1997 January Floods	Flood	Storms	DR-1155	1/2/97- 1/31/97	1/4/1997
1996	Torrential Winds and Rain	Flood	Storms	GP 96-01	1/21/1996	_
1995	1995 Late Winter Storms	Flood	Storms	DR-1046	Proclaimed	1/10/1995
1995	1995 Severe Winter Storms	Flood	Storms	DR-1044	1/6/95- 3/14/95	1/13/1995
1989	Loma Prieta Earthquake	Earthquake	Earthquake	DR-845	10/18/89- 10/30/89	10/18/1989
1986	1986 Storms	Flood	Storms	DR-758	2/18-86- 3/12/86	2/18/1986
1983	Winter Storms	Flood	Flood	DR-677	12/8/82- 3/21/83	2/9/1983
1982	High Tides and Rains	Flood	Storms	-	12/8/1982	_
1982	Heavy Rains and Flooding	Flood	Storms	DC 82-03	4/1/1982	_
1980	Delta Levee Break	Flood	Levee break	EM-3078	1/23/1980	1/23/1980
1977	1977 Drought	Drought	Drought	EM-3023	-	1/20/1977
1973	Southern Pacific Railroad Fires and Explosions (Roseville)	Fire	Explosion	-	4/30/1973	_
1972	Andrus Island Levee Break	Flood	Levee break	DR-342	6/21/1972	6/27/1972
1969	1969 Storms	Flood	Storms	DR-253	1/23/69- 3/12/69	1/26/1969
1964	1964 Late Winter Storms	Flood	Storms	DR-183	_	12/24/1964
1963	1963 Floods	Flood	Storms	_	2/14/1964	_
1958	1958 April Storms and Floods	Flood	Storms	DR-52	4/5/1958	4/4/1958
1958	1958 February Storms and Floods	Flood	Storms	CDO 58-03	2/26/1958	-
1955	1955 Floods	Flood	Flood	DR-47	12/22/1955	12/23/1955
1950	1950 Floods	Flood	Flood	OCD 50-01	11/21/1950	_

Source: FEMA, Cal OES

### Sacramento County Disaster Declaration Summary Table by Hazard Type 1950-2020

Disaster Type		State Declarations		Federal Declarations
	Count	Years	Count	Years
Drought	2	2008, 2014	1	1977
Economic	1	2001	0	_
Earthquake	1	1989	2	1989, 2014
Flood (including heavy rains and storms)	19	1950, 1955, 1958 (twice), 1963, 1969, 1982 (twice), 1983, 1986, 1995 (twice), 1996, 1997, 1998, 2008, 2017 (three times)	14	1955, 1958, 1964, 1969, 1983, 1986, 1995 (twice), 1997, 1998, 2006, 2017 (three times)
Hurricane	0	_	1	2005
Levee Break	2	1972, 1980	2	1972, 1980
Pandemic	1	2020	1	2020
Fire	1	1973	0	-
Totals	27	-	21	-

Source: FEMA, Cal OES

#### Disasters since 2016 Plan

As detailed above, there have been four federal disaster declarations and three state disaster declarations since the 2016 plan:

- > 2017 Floods (three federal and two state)
- > 2020 Pandemic (state and federal)

### NCDC Severe Weather Events for Sacramento County 1950-5/31/2020\*

Event Type	Number of Events	Deaths	Deaths (indirect	Injuries	Injuries (indirect)	Property Damage	Crop Damage
Cold/Wind Chill	14	0	1	0	0	\$0	\$0
Dense Fog	6	6	1	38	0	\$2,120,000	\$0
Dense Smoke	2	0	0	0	0	\$0	\$0
Drought	32	0	0	0	0	\$0	\$0
Excessive Heat	5	6	2	1	0	\$0	\$0
Extreme Cold/Wind Chill	1	0	0	0	0	\$0	\$0
Flash Flood	4	1	0	0	0	\$4,400,000	\$0
Flood	80	1	0	1	0	\$8,877,000	\$7,800,000
Frost/Freeze	8	0	0	0	0	\$200,000	\$5,000,000
Funnel Cloud	7	0	0	0	0	\$0	\$0
Hail	9	0	0	0	0	\$111,030	\$0
Heat	33	0	1	30	1	\$0	\$0

Event Type	Number of Events	Deaths	Deaths (indirect	Injuries	Injuries (indirect)	Property Damage	Crop Damage
Heavy Rain	28	0	0	1	0	\$365,000	\$50,000
Heavy Snow	1	0	0	0	0	\$0	\$0
High Surf	1	0	0	0	0	\$0	\$0
High Wind	40	1	0	0	0	\$8,957,000	\$39,000
Lightning	1	0	0	0	0	\$150,000	\$0
Strong Wind	26	0	2	2	1	\$3,651,000	\$0
Thunderstorm Winds	9	0	0	0	0	\$50,000	\$0
Tornado	13	0	0	0	0	\$1,480,000	\$0
Wildfire	7	0	1	2	0	\$5,000,000	\$0
Winter Storm	2	0	0	0	0	\$0	\$0
Total	338	15	8	75	2	\$35,411,030	\$12,889,000

Source: NCDC

<sup>\*</sup>Note: Losses reflect totals for all impacted areas

<sup>\*\*</sup>Due to the regional nature of reporting certain hazard events, these hazards are included in the NCDC database for Sacramento County

### Sacramento County Hazards Comparison Summary

2016 Sacramento County Plan	General Plan Safety Element	2018 State of California Plan Applicable Hazards	Proposed Sacramento County 2021 Hazards
Agricultural Hazards	_	Agricultural and Silvicultural Pests and Diseases	Agricultural Hazards
Bird Strike	_	-	_
Climate Change	_	Climate Change and Related	Climate Change
Dam Failure	Flooding	Dam Failure	Dam Failure
Drought/Water Shortage	_	Droughts and Water Shortage	Drought & Water shortage
Earthquake	Seismic and Geologic Hazards	Earthquake	Earthquake/ Earthquake Liquefaction
Earthquake: Liquefaction	Seismic and Geologic Hazards	Earthquake	Earthquake: Liquefaction
Flood: 100/200/500-year	Flooding	Flood	Flood: 100/200/500-year
Flood: Localized Stormwater Flooding	Flooding	Flood	Flood: Localized Stormwater Flooding
Landslides	Seismic and Geologic Hazards	Landslide	Landslides
Levee Failure	Flooding	Levee Failure and Safety	Levee Failure
_	_	Pandemic	Pandemic
River/Stream/Creek Bank Erosion	Seismic and Geologic Hazards	Part of Flood hazard	River/Stream/Creek Bank Erosion
Severe Weather: Extreme Temperatures – Cold/Freeze	_	Severe Weather and Storms	Severe Weather: Extreme Cold/ Freeze
Severe Weather: Extreme Temperatures – Heat	_	Severe Weather and Storms	Severe Weather: Extreme Heat
Severe Weather: Fog	-	Severe Weather and Storms	Severe Weather: Fog
Severe Weather: Heavy Rains and Storms (Thunderstorms, Hail, and Lightning)	_	Severe Weather and Storms	Severe Weather: Heavy rain and Storms
Severe Weather: Wind and Tornadoes	_	Severe Weather and Storms	Severe Weather: Wind and Tornado
Subsidence	Seismic and Geologic Hazards	Part of Geologic Hazards	Subsidence
Volcano	_	Volcano	Volcanoes
Wildfire (Burn Area/Smoke)	Fire Hazards	Wildfire	Wildfire

#### Sacramento County Hazard Identification 2021

Hazard	Geographic Extent	Likelihood of Future Occurrences	Magnitude/ Severity	Significance	Climate Change Influence
Climate Change					_
Dam Failure					Medium
Drought & Water Shortage					High
Earthquake/ Earthquake Liquefaction					Low
Floods: 1%/0.2% annual chance					Medium
Floods: Localized Stormwater					Medium
Landslides					Medium
Levee Failure					Medium
Pandemic					Medium
Severe Weather: Extreme Cold and Freeze					Medium
Severe Weather: Extreme Heat					High
Severe Weather: Heavy Rains and Storms					Medium
Severe Weather: High Winds and Tornadoes					Medium
Wildfire					High
Geographic Extent Limited: Less than 10% of planning area Significant: 10-50% of planning area Extensive: 50-100% of planning area	catastrophic—More than 50 percent of property severely damaged; shutdow of facilities for more than 30 days; and/or multiple deaths critical—25-50 percent of property severely damaged; shutdown of facilities				of facilities

Highly Likely: Near 100% chance of occurrence in next year, or happens every year.

Likely: Between 10 and 100% chance of occurrence in next year, or has a recurrence interval of 10 years or less. Occasional: Between 1 and 10% chance of occurrence in the next year, or has a recurrence interval of 11 to 100 years.

Unlikely: Less than 1% chance of occurrence in next 100 years, or has a recurrence interval of greater than every 100 years.

Limited—10-25 percent of property severely damaged; shutdown of facilities for more than a week; and/or injuries/illnesses treatable do not result in permanent disability

Negligible—Less than 10 percent of property severely damaged, shutdown of facilities and services for less than 24 hours; and/or injuries/illnesses treatable with first aid

#### Significance

Low: minimal potential impact Medium: moderate potential impact High: widespread potential impact

#### Climate Change Influence

Low: minimal potential impact Medium: moderate potential impact High: widespread potential impact

#### HISTORIC HAZARD EVENTS WORKSHEET

Please fill out one sheet for each significant hazard event with as much detail as possible. Attach supporting documentation, photocopies of newspaper articles, or other original sources.

Type of event		
Nature and magnitude of event		
Location		
Date of event		
Injuries		
Deaths		
Property damage		
Infrastructure damage		
Crop damage		
Business/economic impacts		
Road/school/other closures		
Other damage		
Insured losses		
Federal/state disaster relief funding		
Opinion on likelihood of occurring again		
Source of information		
Comments		
		Please return worksheets by mail, email, or fax to:
Prepared by:		Jeanine Foster, Foster Morrison 10298 Boulder Ridge Dr
Phone:		Peyton, CO 80831
Email:		fax: (720) 893-0863 email: jeanine.foster@fostermorrison.com
Date:		chian jenime tostet w tostet motifisom com

### A.4.2. Risk Assessment Meeting Handouts

### Status of the 2021 Sacramento LHMP Update Project/Next Steps

#### LHMP Update Project Schedule/Key Dates

#### 2021 LHMP Update Meetings

- March 24 (Wednesday) HMPC Meeting #3 (Mitigation Strategy: Goals Development) (1:30-3:30 pm)
- March 30 (Tuesday) HMPC Meeting #4 (Mitigation Strategy: Actions and Projects) (1:30-4:00 pm)
- > August 3 (Tuesday) Public Meeting #2 (5:30-7:00 pm)
- > August 4 (Wednesday) HMPC Meeting #5 (1:30-4:00 pm)

#### Mitigation Strategy Meetings - Follow up

- > April 2 (Friday) Mitigation Strategy Actions and Projects processed and voting site launched
- > April 9 (Friday) Voting ends
- > April 13 (Tuesday) Foster Morrison to send Mitigation Action prioritization follow up to HMPC
- ➤ May 7 (Friday) Planning Team Mitigation Action (Project) Worksheets due to Foster Morrison

#### **LHMP Document Drafts**

- ➤ March 15 April 1: Foster Morrison to send out Jurisdictional Annexes for input
- ➤ May 1: Jurisdictions to return updated Annexes to Foster Morrison
- May 21 (Friday): HMPC (First) Draft LHMP to County
- ➤ **June 18** (Friday): HMPC comments due on Draft Plan
- > July 2 (Friday): Comments incorporated into Public Review (Second) Draft to County
- ➤ July 12 (Monday): Public Review Draft on County website
- August 13 (Friday): all Planning Team and Public input to Foster Morrison
- ➤ **September:** Public and HMPC comments incorporated and LHMP submittal to Cal OES September 2021

#### Participating Jurisdictions

- County
- All 7 incorporated communities (have base data returned from all but 2 cities)
- ➤ 13 Reclamation District Annexes (have base data returned for all but 7 RDs)
- > 9 other Districts
- > 30 Total Participating Jurisdictions

Table 4 Sacramento County Hazard Identification Table

Hazard	Geographic Extent	Likelihood of Future Occurrences	Magnitude/ Severity	Significance	Climate Change Influence
Climate Change	Extensive	Likely	Limited	Medium	-
Dam Failure	Significant	Occasional	Catastrophic	High	Medium
Drought & Water Shortage	Extensive	Likely	Limited	Medium	High
Earthquake	Extensive	Occasional	Catastrophic	Medium	Low
Earthquake Liquefaction	Limited	Occasional	Critical	Medium	Low
Floods: 1%/0.2% annual chance	Significant	Likely	Catastrophic	High	Medium
Floods: Localized Stormwater	Extensive	Highly Likely	Limited	Medium	Medium
Landslides, Mudslides, and Debris Flow	Limited	Occasional	Limited	Low	Medium
Levee Failure	Extensive	Occasional	Critical	High	Medium
Pandemic	Extensive	Likely	Catastrophic	Medium	Medium
Severe Weather: Extreme Cold and Freeze	Extensive	Highly Likely	Limited	Medium	Medium
Severe Weather: Extreme Heat	Extensive	Highly Likely	Limited	Medium	High
Severe Weather: Heavy Rains and Storms	Extensive	Highly Likely	Limited	Medium	Medium
Severe Weather: Wind and Tornado	Extensive	Highly Likely	Limited	Medium	Low
Subsidence	Significant	Highly Likely	Limited	Medium	Medium
Volcano	Extensive	Unlikely	Negligible	Low	Low
Wildfire	Significant	Highly Likely	Critical	High	High

#### Geographic Extent

Limited: Less than 10% of planning area Significant: 10-50% of planning area Extensive: 50-100% of planning area

#### Likelihood of Future Occurrences

Highly Likely: Near 100% chance of occurrence in next year, or happens every year.

Likely: Between 10 and 100% chance of occurrence in next year, or has a recurrence interval of 10 years or less.

Occasional: Between 1 and 10% chance of occurrence in the next year, or has a recurrence interval of 11 to 100 years. Unlikely: Less than 1% chance of occurrence in next 100 years, or has a recurrence interval of greater than every 100 years.

#### Magnitude/Severity

Catastrophic—More than 50 percent of property severely damaged; shutdown of facilities for more than 30 days; and/or multiple deaths Critical—25-50 percent of property severely damaged; shutdown of facilities for at least two weeks; and/or injuries and/or illnesses result in permanent disability

Limited—10-25 percent of property severely damaged; shutdown of facilities for more than a week; and/or injuries/illnesses treatable do not result in permanent disability

Negligible—Less than 10 percent of property severely damaged, shutdown of facilities and services for less than 24 hours; and/or injuries/illnesses treatable with first aid

#### Significance

Low: minimal potential impact Medium: moderate potential impact High: widespread potential impact

#### Climate Change Influence

Low: minimal potential impact Medium: moderate potential impact High: widespread potential impact

### Risk Assessment Methodology

### Calculating Likelihood of Future Occurrence

The frequency of past events is used in this section to gauge the likelihood of future occurrences. Based on historical data, the likelihood of future occurrence is categorized into one of the following classifications:

- ➤ **Highly Likely**: Near 100% chance of occurrence in next year, or happens every year.
- Likely: Between 10 and 100% chance of occurrence in next year, or has a recurrence interval of 10 years or less.
- **Occasional**: Between 1 and 10% chance of occurrence in the next year, or has a recurrence interval of 11 to 100 years.
- ➤ Unlikely: Less than 1% chance of occurrence in next 100 years, or has a recurrence interval of greater than every 100 years.

### Calculating Vulnerability

Vulnerability is measured in general, qualitative terms, and is a summary of the potential impact based on past occurrences, spatial extent, and damage and casualty potential:

- **Extremely Low**: The occurrence and potential cost of damage to life and property is very minimal to non-existent.
- **Low**: Minimal potential impact. The occurrence and potential cost of damage to life and property is minimal.
- ➤ Medium: Moderate potential impact. This ranking carries a moderate threat level to the general population and/or built environment. Here the potential damage is more isolated and less costly than a more widespread disaster.
- ➤ **High**: Widespread potential impact. This ranking carries a high threat to the general population and/or built environment. The potential for damage is widespread. Hazards in this category may have already occurred in the past.
- **Extremely High:** Very widespread and catastrophic impact.

### Defining Significance (Priority) of a Hazard

Defining the significance or priority of a hazard to a community is based on a subjective analysis of several factors. This analysis is used to focus and prioritize hazards and associated mitigation measures for the plan. These factors include the following:

- **Past Occurrences**: Frequency, extent, and magnitude of historic hazard events.
- **Likelihood of Future Occurrences**: Based on past hazard events.
- Ability to Reduce Losses through Implementation of Mitigation Measures: This looks at both the ability to mitigate the risk of future occurrences as well as the ability to mitigate the vulnerability of a community to a given hazard event.

# Risk Assessment Summary: Sacramento County Planning Area

### Climate Change

- ➤ The 2013 and 2018 State of California Multi-Hazard Mitigation Plan stated that climate change is already affecting California. Sea levels have risen by as much as seven inches along the California coast over the last century, increasing erosion and pressure on the state's infrastructure, water supplies, and natural resources. The State has also seen increased average temperatures, more extreme hot days, fewer cold nights, a lengthening of the growing season, shifts in the water cycle with less winter precipitation falling as snow, and both snowmelt and rainwater running off sooner in the year. Climate Change has the potential to alter the nature and frequency of most hazards.
- THE SACRAMENTO COUNTY CLIMATE ACTION PLAN (CAP) VULNERABILITY ASSESSMENT HAD LOTS OF GREAT CLIMATE CHANGE INFO THAT WE USED IN 2016. WHAT IS THE STATUS OF THE FINAL CAP STILL A DRAFT IN FEBRUARY 2021?
- > DOES ANYONE HAVE ANY CLIMATE CHANGE CONCERNS/ISSUES TO NOTE?
- ➤ Likelihood of Future Occurrence: Likely
- Vulnerability: Medium
- Priority Hazard

#### Dam Failure

- ➤ There are 27 dams in Sacramento County constructed for flood control, storage, electrical generation, and recreational purposes. Of the 27 dams, 11 are rated as High Hazard, 6 as Significant Hazard, and 10 as Low Hazard.
- ➤ 2 Extremely High and 5 High Hazard dams located in neighboring counties also have the potential to impact the Sacramento County Planning Area.
- > Since the 2016 LHMP, Folsom Dam has made significant improvements and are continuing to do so. A failure of this dam is unlikely; a significant (200-year) type release would be the likely event.
- A search of the National Performance of Dams database data shows two dam failure incidents for Sacramento County since 1994, both related to the Folsom Dam. However, these incidents were limited in scope and since the incidents occurred, improvements to the Folsom Dam system have been made. Since the 2016 LHMP, the Oroville spillway incident occurred. No disaster declaration in Sacramento for this Oroville event.
- ➤ ANY SPECIFIC DAM ISSUES/CONCERNS TO NOTE?
- Likelihood of Future Occurrence: Occasional
- Vulnerability: Extremely High
- Priority Hazard

### Drought and Water Shortage

- ➤ Historical drought data for the Sacramento County Planning Area and region indicate there have been 5 significant multi-year droughts in the last 84 years.
- ➤ 1 federal disaster declarations in 1977; 1 state disaster declaration in 2008; 1 drought State of Emergency in 2014.
- > 15 USDA Secretarial Disaster Declarations from drought in Sacramento County since 2002.

- WHAT HAS BEEN IMPACTED THE MOST? HOW HAS WATER SUPPLY BEEN AFFECTED IN THE COUNTY FROM THIS MOST RECENT DROUGHT? WHAT ARE THE MOST SIGNIFICANT CONCERNS MOVING FORWARD?
- ➤ Likelihood of Future Occurrence: Likely
- Vulnerability: HighPriority Hazard

#### **Earthquake**

- ➤ Geological data indicates that no major active faults transect the County; however, there are several subsurface faults in the Delta area. Numerous faults are located in neighboring counties.
- Recent seismic studies of the Delta area show areas of significant seismic risk.
- ➤ There have been two disaster declarations in Sacramento County: 1989 Loma Prieta; 2014 Napa
- ➤ There have been several felt occurrences in the County from area earthquakes, with limited damages to the County: USGS reports 40 earthquakes of 5.0 magnitude or greater within 90 miles of Sacramento County since 1850. Only 2 (5.1 and 5.09) of these occurred since the 2014 Napa earthquake, both in 2016.
- > WHAT ARE THE MOST SIGNIFICANT ISSUES RELATED TO EARTHQUAKE?
- ➤ Likelihood of Future Occurrence: Unlikely large, damaging earthquake; Occasional minor earthquake
- > Vulnerability: High
- Priority Hazard

### Earthquake: Liquefaction

- Sacramento County has two areas that have been suggested as posing potential liquefaction problems due to loose sandy soils and silt and presence of faults- the downtown area and the Delta.
- Although no historic examples of seismically induced levee failure are known in the Delta, the modern levee network has not been subjected to strong shaking. Again recent data shows a significant seismic risk in the Delta that could lead to levee failures.
- ▶ HAVE THERE BEEN ANY ISSUES IN THE COUNTY ASSOCIATED WITH LIQUEFACTION?
- ➤ Likelihood of Future Occurrence: Occasional
- Vulnerability: High
- Priority Hazard

#### Flood Hazards

#### 1%/0.5%/0.2% year

- Historically, portions of Sacramento County have always been at risk to flooding because of its annual percentage of rainfall and the number of watercourses and miles of levees that traverse the County.
- Multiple state and federal disaster declarations related to heavy rains and flooding.
- ➤ PLEASE EACH JURISDICTION PROVIDE PAST OCCCURRENCES OF FLOOD EVENTS SINCE THE 2016 LHMP.
- Likelihood of Future Occurrence: 1%-Occasional; 0.5%-Unlikely; 0.2%-Unlikely
- Vulnerability: High
- Priority Hazard

#### Localized/Stormwater flooding

- ➤ Significant localized flood history in the County occurs annually
- Each jurisdiction is updating this information on problem areas
- Likelihood of Future Occurrence: Highly Likely
- Vulnerability: Medium
- Priority Hazard

#### Landslides and Debris Flows

- The NCDC contains no records of landslides in the County. There have been no disaster declarations associated with landslides in Sacramento County.
- The topography of the majority of Sacramento County is relatively flat and not subject to landslide. In Sacramento County, only a narrow strip along the eastern boundary, from the Placer County line to the Cosumnes River, is considered to have landslide potential. However, future slides on these slopes are expected to be minor in nature and do not pose a large scale threat to life or property. The American River Bluffs downstream from Folsom and in Fair Oaks and Carmichael are considered stable and are generally not subject to fracture or landslides. TRUE? OTHER AREAS? PAST OCCURRENCES?
- Likelihood of Future Occurrence: Unlikely
- Vulnerability: Low
- Non-Priority Hazard

#### Levee Failure

- Over 500 miles of levees throughout the County.
- There have been two federal disaster declarations in Sacramento County related to levee failure: 1980 Delta Levee Break and 1972 Andrus Island Levee Break.
- Although numerous documented levee breaks in the Delta area since 1900, most were prior to 1990 and do not reflect future failure potential due to extensive levee improvements in the area.
- Various levee systems improvements are in process throughout the Planning Area that will reduce overall risk of this hazard.
- WHAT ARE THE MOST SIGNIFICANT AREAS/CONCERNS/ISSUES WITH THESE LEVEES MOVING FORWARD?
- ➤ Likelihood of Future Occurrence: Occasional
- Vulnerability: Extremely High
- Priority Hazard

#### **Pandemic**

- The 20<sup>th</sup> Century had 3 Pandemics (WHO): 1918-1919 Influenza Pandemic (H1N1),1957-1958 Influenza Pandemic (H2N2), and the 1968 Influenza Pandemic (H3N2). The 21st Century had 2 Pandemics (WHO): 2009 Swine Flu (H1N1) and 2020 Covid-19.
- One 2020 state and federal declaration for Covid-19; the NCDC does not track pandemics.
- As of mid-February 2021, there had been over 90,000 cases of Covid-19 in the County and around 1,372 deaths.
- ➤ WHAT ARE SACRAMENTO COUNTY'S BIGGEST COVID-19 IMPACTS/RESPONSE EFFORTS/PRIMARY ISSUES/CONCERNS?

- ➤ WHAT ABOUT THE 2009 SWINE FLU?
- ➤ Likelihood of Future Occurrence: Likely
- Vulnerability: High
- Priority Hazard

#### Severe Weather

### Extreme Temperatures: Cold and Freeze

- Annual occurrences of winter weather, including extreme cold and freeze. The lowest recorded daily extreme was 17°F on December 11, 1932. In a typical year, minimum temperatures fall below 32°F on 8.3 days with no days falling below 0°F.
- ➤ 4 USDA Secretarial Disaster Declarations from cold and freeze in Sacramento County since 2002.
- The NCDC data recorded 26 cold and freeze incidents for Sacramento County since 1993.
- No state or FEMA disaster declarations related to cold or freeze.
- ANY NOTABLE EXTREME COLD/FREEZE EVENTS SINCE 2016 PLAN? WE HAVE NOTED THAT SIX DEATHS OCCURRED IN 2018 AND ANOTHER SIX OCCURRED IN 2019 DUE TO ENVIRONMENTAL EXPOSURE DUE TO EXTREME COLD EVENTS.
- ➤ Likelihood of Future Occurrence: Highly Likely
- Vulnerability: Medium
- Non-Priority Hazard

#### Extreme Heat

- Annual occurrences it gets hot every summer. The highest recorded daily extreme was 114°F on July 17, 1925. In a typical year, maximum temperatures exceed 90°F on 65.4 days.
- ➤ 2 USDA Secretarial Disaster Declarations from extreme heat in Sacramento County since 2002.
- > The NCDC data shows 38 extreme heat incidents for Sacramento County since 1993.
- ANY NOTABLE EXTREME HEAT EVENTS SINCE 2016 (WE HAVE EVENTS IN 2017 AND 2020 WHERE COOLING CENTERS WERE OPENED)?
- ➤ PSPS events had occurred in the Region on June 8-9 of 2019, August 23-25 of 2019, and again on September 23-24 of 2019. OTHERS DO YOU KNOW IF YOU WILL HAVE PSPS EVENTS IN THE FUTURE?
- > Climate change will affect this hazard in the future.
- Likelihood of Future Occurrence: Highly Likely
- > Vulnerability: Medium
- Priority Hazard?

#### Heavy Rains and Storms (Thunderstorms, Hail, Lightning)

- > Significant County history: annual occurrences
- Multiple state (14) and federal (19) disaster declarations associated with Heavy Rains and Storms and Flooding. 9 USDA Secretarial Disaster Declarations from heavy rains and storms in Sacramento County since 2002.
- ➤ The NCDC data shows 38 extreme heavy rains and storm events for Sacramento County since 1950.
- > Severe storms/heavy rains are the primary cause of most major flooding.
- ➤ ANY NOTABLE HEAVY RAINS/STORM EVENTS SINCE 2016?

- Likelihood of Future Occurrence: Highly Likely
- Vulnerability: Medium
- Priority Hazard

### Wind and Tornadoes

- > Annual occurrences of wind events
- The NCDC data shows 95 high wind events for Sacramento County since 1993.
- The NCDC data shows 19 tornado events (7 funnel clouds, 8 F0s, 3 F1s, 1 F2) for Sacramento County since 1993.
- ANY NOTABLE HIGH WINDS OR TORNADO EVENTS SINCE 2011?
- Likelihood of Future Occurrence: Highly Likely
- Vulnerability: Low
- Non-Priority Hazard

#### Subsidence

- Subsidence in the Delta has been a historical problem, occurring on an annual basis. Areas with peat thickness over 10 feet have a great potential for continued subsidence.
- > ANY NOTABLE AREAS OF CONCERN BOTH INSIDE AND OUTSIDE OF THE DELTA AREA?
- Likelihood of Future Occurrence: Highly Likely
- Vulnerability: Low
- Non-Priority Hazard

#### Volcano

- ➤ Of the approximately 20 volcanoes in the California, only a few are active and pose a threat. Of these, Long Valley Caldera and Lassen Peak are the closest to Sacramento County.
- According to the State Multi-Hazard Mitigation Plan, Sacramento County is not considered to be vulnerable to eruption, but could see some ash (depending on wind direction) from these volcanoes.
- ➤ Likelihood of Future Occurrence: Unlikely
- > Vulnerability: Extremely Low
- Non-Priority Hazard

#### Wildfire

- Wildfires occur on an annual basis in the Sacramento County Planning Area
- Any ignition has the potential to become an out of control wildfire.
- Likelihood of Future Occurrence: Highly Likely
- > Vulnerability: High
- Priority Hazard

### A.4.3. Mitigation Strategy Meeting Handouts

Handouts specific to the Risk Mitigation Assessment Strategy Meetings can be found in Appendix C.

### A.4.4. Final HMPC Meeting Handouts

The Final Meeting handout is contained in Section 2.2 of the Base Plan.

### A.4.5. <u>Initial Early Public Meeting Handouts</u>

#### Sacramento County LHMP Update: 2021 Hazards

- Climate Change
- Dam Failure
- Drought & Water Shortage
- **Earthquake**
- > Earthquake Liquefaction
- Floods: 1%/0.2% annual chance
- Floods: Localized Stormwater
- Landslides, Mudslides, and Debris Flow
- Levee Failure
- Pandemic
- > Severe Weather: Extreme Cold and Freeze
- > Severe Weather: Extreme Heat
- > Severe Weather: Heavy Rains and Storms
- > Severe Weather: Wind and Tornado
- Subsidence
- Volcano
- Wildfire

## Sacramento County Historic Hazard Worksheet (Past Occurrences)

Please fill out one sheet for each significant hazard event with as much detail as possible. Attach supporting documentation, photocopies of newspaper articles, or other original sources.

Type of event								
Nature and magnitude of event								
Location								
Date of event								
Injuries								
Deaths								
Property damage								
Infrastructure damage								
Crop damage								
Business/economic impacts								
Road/school/other closures								
Other damage								
Insured losses								
Federal/state disaster relief funding								
Opinion on likelihood of occurring again								
Source of information								
Comments								
		Please return worksheets by mail, email, or fax to:						
Prepared by: Phone: Email:		Jeanine Foster, Foster Morrison  10298 Boulder Ridge Dr. Peyton, CO 80831 fax: (720) 893-0863 email: jeanine.foster@fostermorrison.com						
						Date:		, ,

# A.4.6. Final Public Meeting Handouts

The Final Meeting handout is contained in Section 2.2 of the Base Plan. There were no handouts for this meeting; only a PowerPoint presentation.